	De	etective		
	Summa	ary of Case	es	
CASE DESCRIPTION	Previous Month 2018	NEW CASES NOVEMBER 2018	Monthly CLOSED CASES	TOTAL
Accident, Hit & Run	0			0
Arson	0			0
Assault	0			0
Assist Other Agency	0			0
Burglaries	35			(5) 35
Criminal Mischief / Vandalism	4			4
Child & Family Offense (Abuse)	3	1	4	0
Death Investigation	2	2	1	3
Drug Offense	0			Ō
Harassment by Communication	0			0
Fraud (Forgery, Id Theft, etc.)	15			15
Receiving Stolen Property	0			Ō
Robbery	8			8
Suspicious Activity	0			0
Theft	38			(6) 38
Trespass	0			0
Miscellaneous	3			3
Threat to Official	1			1
Sex Offense				
Adult	2			2
Juvenile	11	1	2	10
TOTAL OPEN CASES	122	4	7	<u> </u>
New Cases Assigned	4	MTH	1	
Closed Cases*	60	YTD		
Warrants Served	1	MTH		
Surveillance Hours Conducted**		MTH		

*cold cases are marked in ()

Category	UCR Code/Description	MTD Count
	AID/ASSIST OTHER POLICE DEPT/AGENCY	2
	ASSIST AMBULANCE	4
	CRASH	8
MISCELLANE	ous	
	CRIMINAL TRESPASS DRUG PARAPHERNALIA	1
	FALSE IDENTIFICATION TO POLICE	1
	FOUND PROPERTY	2
	INTELLECTUAL DISABILITY CASE/COMMITMENT	2
	PATROL INFORMATION PFA ORDERS	1
	STATE DOG LAWS	1
	SUICIDE / ATTEMPTED SUICIDE	1
	WARRANT SERVICE	2
NOISE		
	ANIMAL (DOG, STOCK, ETC)	1
	DOMESTIC CLISPICIOUS ACTIVITY	1
	SUSPICIOUS ACTIVITY	1
	401 - ASSAULT WITH FIREARM	1
	404 - ASSAULT WITH HANDS, FISTS, FEET	1
	601 - THEFT BICYCLES	1
	609 - THEFT ALL OTHER	2
	1101 - FRAUD BAD CHECKS	1
	1102 - FRAUD ACCESS DEVICE FRAUD	1
	1103 - FRAUD IDENTITY THEFT	1
	1108 - FRAUD ALL OTHER	1
	1405 - CRIMINAL MISCHIEF / VANDALISM NON-RESIDENCE	2
	1407 - CRIMINAL MISCHIEF / VANDALISM RESIDENCE	1
	1408 - CRIMINAL MISCHIEF / VANDALISM VEHICLE	1
	1802 - DRUG VIOLATION POSSESSION OF MARIJUANA	1
	2002 - OFFENSES AGAINST FAMILY ENDANGERMENT OF CHILD	1
	2003 - OFFENSES AGAINST FAMILY ALL OTHERS	2
	2101 - DUI DUI CRASH RELATED	2

MOUNT JOY BOROUGH (36413) UCR Report MTD 11/01/2018 thru 11/30/2018

Category	UCR Code/Description	MTD Count
	2102 - DUI DUI NON-CRASH RELATED	3
	2301 - DRUNKENNESS PUBLIC DRUNKENNESS	1
	2402 - DISORDERLY CONDUCT HARASSMENT - BY COMMUNICATIONS	1
	2403 - DISORDERLY CONDUCT HARASSMENT - CONDUCT / ALARMED	1
	2404 - DISORDERLY CONDUCT HARASSMENT - CONDUCT / DOMESTIC VIOLENCE / ALARMED	1
	2480 - DISORDERLY CONDUCT OTHER	1
	3519 - CRASH ALL OTHERS - REPORTABLE	1
	Total UCR Count for MOUNT JOY BOROUGH POLICE DEPARTMENT	58

Total UCR Incidents Previous Year Month of Nov, 2017 Total CAD Incidents Previous Year Month of Nov, 2017	61 391
Total Incidents Previous Year To Date	5818
Total UCR Reportable Incidents For Month of Nov, 2018	58
Total CAD Incidents For Month of Nov, 2018	467
Total Incidents Year to Date	6117

BOROUGH OF MOUNT JOY POLICE DEPARTMENT

Maurice Williams Chief of Police

21 East Main Street Mount Joy, PA 17552

ARREST REPORT NOVEMBER 2018

TRAFFIC ARRESTS

Accident Involving Damage to Attended Vehicle. 1 Careless Driving. 1 Drivers Required to be Licensed 1 Driving While Operating Privilege is Suspended or Revoked 4 Failed to Drive Within a Single Lane. 1 Failed to Stop & Provide Information to Owner of Unattended Vehicle. 1 General Lighting Requirements 2 Handheld Mobile Phone. 1 Moved Vehicle From Stopped Position 1 Notice of Change of Name or Address 1 Obedience to Traffic- Control Devices 2 One-Way Roadways & Rotary Traffic Islands 1 Operated a Vehicle Without Lighted Head Lights 1 Operation Following Suspension of Registration 5 Operation of Vehicle Without Official Certificate of Inspection 2 Operation of Vehicle With Suspended License 4 Racing on Highways 1 Reckless Driving 1 Registration & Certificate of Title Required 5	Accident Involving Damage to Attended Vehicle	.1
Driving While Operating Privilege is Suspended or Revoked 4 Failed to Drive Within a Single Lane	Careless Driving	.1
Driving While Operating Privilege is Suspended or Revoked 4 Failed to Drive Within a Single Lane	Drivers Required to be Licensed	.1
Failed to Stop & Provide Information to Owner of Unattended Vehicle 1 General Lighting Requirements 2 Handheld Mobile Phone 1 Moved Vehicle From Stopped Position 1 Notice of Change of Name or Address 1 Obedience to Traffic- Control Devices 2 One-Way Roadways & Rotary Traffic Islands 1 Operated a Vehicle Without Lighted Head Lights 1 Operation Following Suspension of Registration 5 Operation of Vehicle Without Official Certificate of Inspection 2 Operation of Vehicle With Suspended License 4 Racing on Highways 1 Reckless Driving 1	Driving While Operating Privilege is Suspended or Revoked	.4
General Lighting Requirements 2 Handheld Mobile Phone 1 Moved Vehicle From Stopped Position 1 Notice of Change of Name or Address 1 Obedience to Traffic- Control Devices 2 One-Way Roadways & Rotary Traffic Islands 1 Operated a Vehicle Without Lighted Head Lights 1 Operation Following Suspension of Registration 5 Operation of Vehicle Without Official Certificate of Inspection 2 Operation of Vehicle With Suspended License 4 Racing on Highways 1 Reckless Driving 1		
Handheld Mobile Phone 1 Moved Vehicle From Stopped Position 1 Notice of Change of Name or Address 1 Obedience to Traffic- Control Devices 2 One-Way Roadways & Rotary Traffic Islands 1 Operated a Vehicle Without Lighted Head Lights 1 Operation Following Suspension of Registration 5 Operation of Vehicle Without Official Certificate of Inspection 2 Operation of Vehicle With Suspended License 4 Racing on Highways 1 Reckless Driving 1	Failed to Stop & Provide Information to Owner of Unattended Vehicle	.1
Handheld Mobile Phone 1 Moved Vehicle From Stopped Position 1 Notice of Change of Name or Address 1 Obedience to Traffic- Control Devices 2 One-Way Roadways & Rotary Traffic Islands 1 Operated a Vehicle Without Lighted Head Lights 1 Operation Following Suspension of Registration 5 Operation of Vehicle Without Official Certificate of Inspection 2 Operation of Vehicle With Suspended License 4 Racing on Highways 1 Reckless Driving 1	General Lighting Requirements	.2
Notice of Change of Name or Address 1 Obedience to Traffic- Control Devices 2 One-Way Roadways & Rotary Traffic Islands 1 Operated a Vehicle Without Lighted Head Lights 1 Operation Following Suspension of Registration 5 Operation of Vehicle Without Official Certificate of Inspection 2 Operation of Vehicle With Suspended License 4 Racing on Highways 1 Reckless Driving 1	Handheld Mobile Phone	.1
Obedience to Traffic- Control Devices 2 One-Way Roadways & Rotary Traffic Islands 1 Operated a Vehicle Without Lighted Head Lights 1 Operation Following Suspension of Registration 5 Operation of Vehicle Without Official Certificate of Inspection 2 Operation of Vehicle With Suspended License 4 Racing on Highways 1 Reckless Driving 1	Moved Vehicle From Stopped Position	.1
Obedience to Traffic- Control Devices 2 One-Way Roadways & Rotary Traffic Islands 1 Operated a Vehicle Without Lighted Head Lights 1 Operation Following Suspension of Registration 5 Operation of Vehicle Without Official Certificate of Inspection 2 Operation of Vehicle With Suspended License 4 Racing on Highways 1 Reckless Driving 1	Notice of Change of Name or Address	.1
Operated a Vehicle Without Lighted Head Lights 1 Operation Following Suspension of Registration 5 Operation of Vehicle Without Official Certificate of Inspection 2 Operation of Vehicle With Suspended License 4 Racing on Highways 1 Reckless Driving 1	Obedience to Traffic- Control Devices	.2
Operation Following Suspension of Registration	One-Way Roadways & Rotary Traffic Islands	.1
Operation of Vehicle Without Official Certificate of Inspection	Operated a Vehicle Without Lighted Head Lights	.1
Operation of Vehicle With Suspended License	Operation Following Suspension of Registration	.5
Operation of Vehicle With Suspended License	Operation of Vehicle Without Official Certificate of Inspection	.2
Racing on Highways1 Reckless Driving	Operation of Vehicle With Suspended License.	.4
Reckless Driving1	Racing on Highways	.1
	Reckless Driving	.1
	Registration & Certificate of Title Required	
Required Financial Responsibility	Required Financial Responsibility	1
Restraint Systems		
	Stop Signs and Yield Signs	1
Stop Signs and Yield Signs	Traffic Control Signals	
Stop Signs and Yield Signs1		

TOTAL NOV 2018 43

Total NOV 2017 32

CRIMINAL ARRESTS

Criminal Trespass	.1
Disorderly Conduct	.2
DUI.	.6
False ID to Law Enforcement	.1
Harassment	.1
Possession of Small Amount of Marijuana For Personal Use	.1
Possession With Intent to Use Drug Paraphernalia	.2
Public Drunkenness	.1
Reckless Endanger Another Person	.1
Unauthorized Use of Motor Vehicle	

24 HOUR DISPATCH: 717-664-1180 BUSINESS OFFICE: 717-653-1650 Fax: 717-653-0062

BOROUGH OF MOUNT JOY POLICE DEPARTMENT

Maurice Williams Chief of Police

21 East Main Street Mount Joy, PA 17552

TOTAL NOV 2018 17

Total NOV 2017 17

JUVENILE ARRESTS

Burglary.....1

TOTAL NOV 2018 1

Total NOV 2017 1

×. .

4

MOUNT JOY BOROUGH POLICE DEPARTMENT CAD INCIDENT COUNT

11/1/2018 thru 11/30/2018

Miscellaneous/Unknown	225
Ambulance Cali	37
Court/Hearings	6
Crash	10
Fire Call	5
Follow Up	29
Investigation	32
Parking	3
Phone Call	53
Premise Check	7
Processing	2
Service Call	35
Special Detail	6
Traffic Arrest	7
Traffic Detail	1
Verbal Warning	4
Warning	1
Warrants	4
CAD INCIDENT COUNT	467

MOUNT JOY BOROUGH POLICE DEPARTMENT MONIES COLLECTED NOVEMBER 2018

	331.120	Borough Tickets (Other)	\$80.00
	321.310	Bicycle Registration	\$0.00
	380.010	Alarm Fees	\$200.00
	321.600	Mercantile Licenses	\$0.00
	362.100	Police Reports	\$105.00
331.11	331.120	Clerk of Court Disbursement	\$879.88
331.11	331.120	Magisterial Court Disbursement	\$1,612.44

	TOTAL Nov 2018	\$2,877.32
	Total Nov 2017	\$3,736.07
Submitted by:	mand	×
Received by:	D. Ward	_

New Detective Cases

	2010	2011	2012	2013	2014	2015	2016	2017	2018
January	9	15	17	11	0	6	6	7	5
February	12	18	17	4	8	12	6	9	5
March	14	4	17	5	6	11	6	8	7
April	5	5	5	8	4	5	8	6	6
May	10	11	34	7	1	13	2	3	14
June	9	15	13	8	3	10	2	7	3
July	16	17	7	10	5	8	3	20	12
August	10	17	7	8	4	10	12	7	3
September	7	23	13	10	1	6	4	6	4
October	4	7	9	9	11	6	13	7	6
November	6	7	9	9	7	4	10	7	4
December	5	8	10	4	12	6	10	9	

Police Activity Statistics 2018

-									
6117		5326		791	\$40,350.70	19	316	812	TOTAL
									Dec
525	5326	467	791	58	\$2,877.32		17	43	Nov
659	4859	590	733	69	\$2,991.66	6	32	63	Uct
454	4269	389	664	65	\$3,579.78	0	28	40	Sept
478	3880	416	599	62	\$5,074.34		22	63	Aug
679	3464	595	537	84	\$3,355.64	4	24	85	July
623	2869	549	453	74	\$5,198.28	ω	47	97	June
667	2320	567	379	100	\$5,342.27		41	68	May
579	1753	502	279	77	\$3,687.04	1	33	112	Apr
588	1251	501	202	87	\$2,633.01	1	33	/6	Mar
453	750	402	115	51	\$5,611.36	0	34	67	Peb
412	348	348	64	64	\$0.00	1-	S	77	Jan
Totals	YTD	ç, E	YTD			Arrests	Arrests	Arrests	1
Inc / CAD	Total CAD	CAD	Total Inc	Incidents	Deposits	Juvenile	Criminal	Traffic	

FDMJ Monthly Incident Report Summary

November 2018

Responded to **45 alarms** for the month of November 2018 – **584 total alarms** for year as of 11/30/18

Time in service of 15 hours and 45 minutes

Average manpower per incident: 11 members per call for month

Total Man-hours: 136 hours and 15 minutes

Calls by Municipality First Due: 33 first due alarms

- Mount Joy Borough 18
- Rapho Township 9
- Mount Joy Township 3
- East Donegal Township 3

Apparatus used;

- Engine 75-1 17
- Engine 75-2 14
- Truck 75 10
- Squad 75-1 4
- Traffic 75 6
- Duty Chief Vehicle 14
- Duty Officer Vehicle 12

Property pre-incident value: \$3,816,000.00

Property fire loss: \$9,125.00

Property post incident saved: \$3,806,000.00

2018 FDMJ responds to a call every 13 hours & 40 minutes

Total Training hours of 492 hours and 30 min for the month

Fire Prevention Details - 2 smoke detector battery installs

Community Service Details – 4 public service calls and 1 duty crew night.

Notable First Due Calls:

11/19/18 – Giant parking lot Mount Joy Borough – car fire - \$6,000.00 fire loss

11/22/18 - Springville Road Mount Joy Borough - Building fire - \$125.00 fire loss (stove fire)

11/23/18 - East Main St Mount Joy Borough - Building fire - \$500.00 fire loss (heater unit)

11/25/18 - Lumber Street Mount Joy Borough - Building fire - \$500.00 fire loss (stove fire)

11/29/18 - Harvestview North - Mount Joy Borough - Building fire - \$2,000.00 fire loss (stove fire)

Mount Joy, PA

This report was generated on 12/2/2018 2:31:23 PM

Incident Statistics

Start Date: 11/01/2018 | End Date: 11/30/2018

	INCI	DENT COUNT		
INCIDE	ENT TYPE	# IN	CIDENTS	
[EMS	17		
NAME OF A DESCRIPTION OF A	FIRE	28		
TC	DTAL		45	
	SPACE AND A DATE OF A DESCRIPTION OF A DATE OF	NSPORTS (N2 and N3)		
APPARATUS	# of APPARATUS TRANSPORTS	# of PATIENT TRANSPORT	S TOTAL # of PATIENT CONTACTS	
TOTAL				
PRE-INCI	DENT VALUE	L	OSSES	
\$3,81	6,00 0.00	And the second electron rest control and the second	,125.00	
		O CHECKS		
a de la companya de l La companya de la comp	ivation due to malfunction			
T	DTAL		1	
	MUTUAL			
and the second	Туре		Total	
	Given	13		
Ald h	Received		4	
and the second se	No. of the other states of	APPING CALLS		
# UVE	ALAPPING			
UC	- The Provins of the second strategies and a second strategies at a second strategies of the second se	E RESPONSE TIME (Dispatch to	8.89 Amira 0	
	HIS AND SIKEN - AVERAG		and the set of the set	
Station		EMS	FIRE	
Station 75		07:24 0:08:23		
		RAGE FOR ALL CALLS 0:07:55		
LIG	HTS AND SIREN - AVERAG	E TURNOUT TIME (Dispatch to E	nroute)	
Station		EMS	FIRE	
Station 75		0:04:11	0:04:50	
	AVE	ERAGE FOR ALL CALLS	0:04:31	
AG	ENCY	AVERAGE TIME	ON SCENE (MM:SS)	
Fire Departr	nent Mount Joy		21:16	

Only Reviewed Incidents included. CO Checks only includes Incident Types: 424, 736 and 734. # Apparatus Transports = # of incidents where apparatus transported. # Patient Transports = # of PCR with disposition "Treated, Transported by EMS". # Patient Contacts = # of PCR contacted by apparatus. This report now returns both NEMSIS 2 & 3 data as appropriate.



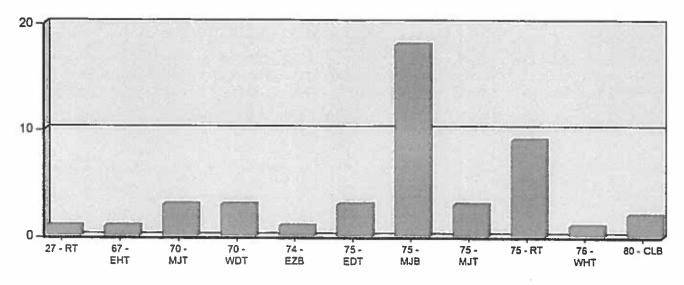
×

Mount Joy, PA

This report was generated on 12/2/2018 2:32:24 PM

Incident Count per Zone for Date Range

Start Date: 11/01/2018 | End Date: 11/30/2018



ZONE	# INCIDENTS
27 - RT - 27 Rapho Township	1
67 - EHT - 67 East Hempfield Township	1
70 - MJT - 70 Mount Joy Township	3
70 - WDT - 70 West Donegal Township	3
74 - EZB - 74 Elizabethtown Borough	1
75 - EDT - 75 East Donegal Township	3
75 - MJB - 75 Mount Joy Borough	18
75 - MJT - 75 Mount Joy Township	3
75 - RT - 75 Rapho Township	9
76 - WHT - 76 West Hempfield Township	1
80 - CLB - 80 Columbia Borough	2
TOTAL:	45

Zone information is defined on the Basic Info 3 screen of an incident. Only REVIEWED incidents included. Archived Zones cannot be unarchived.

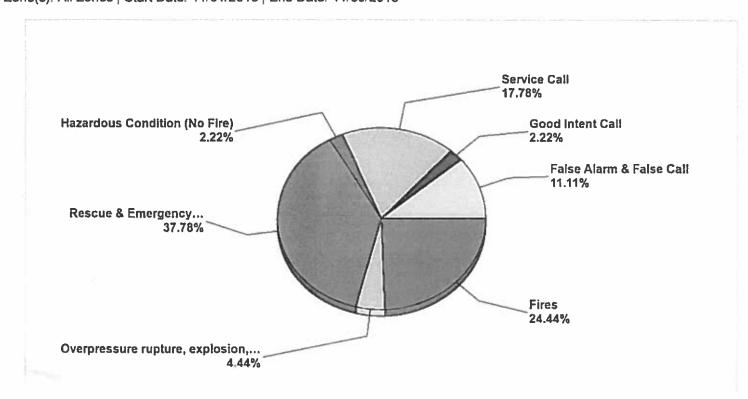


×

Mount Joy, PA


This report was generated on 12/2/2018 2:29:13 PM

Breakdown by Major Incident Types for Date Range Zone(s): All Zones | Start Date: 11/01/2018 | End Date: 11/30/2018




MAJOR INCIDENT TYPE	#INCIDENTS	% of TOTAL
Fires	11	24.44%
Overpressure rupture, explosion, overheat - no fire	2	4.44%
Rescue & Emergency Medical Service	17	37.78%
Hazardous Condition (No Fire)	1	2.22%
Service Call	8	17.78%
Good Intent Call	1	2.22%
False Alarm & False Call	5	11.11%
TOTAL	45	100.00%

Only REVIEWED incidents included. Summary results for a major incident type are not displayed if the count is zero.



X

Detailed Breakdown by Incider	nt Type	
INCIDENT TYPE	#INCIDENTS	% of TOTAL
111 - Building fire	8	17.78%
113 - Cooking fire, confined to container	2	4.44%
131 - Passenger vehicle fire	1	2.22%
210 - Overpressure rupture from steam, other	1	2.22%
251 - Excessive heat, scorch burns with no ignition	1 1 1 1 1 1 1 1 1 1 1 1 1 1 1 1 1 1 1	2.22%
311 - Medical assist, assist EMS crew	6	13.33%
321 - EMS call, excluding vehicle accident with injury	2	4.44%
322 - Motor vehicle accident with injuries	3	6.67%
324 - Motor vehicle accident with no injuries.	3	6.67%
352 - Extrication of victim(s) from vehicle	2	4.44%
360 - Water & ice-related rescue, other	1	2.22%
412 - Gas leak (natural gas or LPG)	1	2.22%
521 - Water evacuation	1	2.22%
550 - Public service assistance, other	1	2.22%
551 - Assist police or other governmental agency	5	11.11%
553 - Public service	1	2.22%
651 - Smoke scare, odor of smoke	1	2.22%
730 - System malfunction, other	1	2.22%
736 - CO detector activation due to malfunction	1	2.22%
743 - Smoke detector activation, no fire - unintentional	- "Adalahi I - Initi" itu alikati u ginakije na po daje jelogovje na po poseme na po na konjenije " 1	2,22%
744 - Detector activation, no fire - unintentional	1	2.22%
745 - Alarm system activation, no fire - unintentional	1.000000000000000000000000000000000000	2.22%
TOTAL INCIDENTS:	45	100.00%



Mount Joy, PA

This report was generated on 12/2/2018 2:27:29 PM

Basic Incident Info with Number of Responding Apparatus and Personnel for Date Range

Start Date: 11/01/2018 | End Date: 11/30/2018

DATE	INCIDENT#	ADDRESS	INCIDENT TYPE	SHIET	ZONE	# APP.	# PERS
1/05/2018	2018-540	629 UNION SCHOOL RD	553 - Public service		75 - EDT - 75 East Donegal Township	1	18
1/06/2018	2018-541	MOUNT JOY RD	322 - Motor vehicle accident with injuries		75 - RT - 75 Rapho Township	4	8
1/08/2018	2018-543	34 WMAIN ST	321 - EMS call, excluding vehicle accident with injury	nicle 75 - MJB - 75 Mount Joy Borough		2	11
11/09/2018	2018-544	41 SPOPLAR ST	111 - Building fire		74 - EZB - 74 Elizabethtown Borough	1	5
11/09/2018	2018-545	MILTON GROVE RD	551 - Assist police or other governmental agency	Active Firefighter s & Fire Police	75 - RT - 75 Rapho Township	1	1
11/09/2018	2018-546	324 BETHEL DR	111 - Building fire	67 - EHT - 67 East Hempfield Township		1	10
11/12/2018	2018-547	36 CIRCLE DR	311 - Medical assist, assist EMS crew	S 75 - RT - 75 Rapho Township		2	6
11/13/2018	2018-548	941 ANDERSON FERRY RD	745 - Alarm system activation, no fire - unintentional		75 - EDT - 75 East Donegal Township	2	5
11/13/2018	2018-549	1708 RIDGE RD	111 - Building fire	Active Firefighter s & Fire Joy Township Police		1	7
11/13/2018	2018-550	432 OLD MARKET ST	730 - System malfunction, other	75 - MJT - 75 Mount Joy Township		3	14
1/14/2018	2018-551	170 283 RT W	551 - Assist police or other governmental agency	70 - MJT - 70 Mount Joy Township		1	2
1/15/2018	2018-553	Rissermill RD	324 - Motor vehicle accident with no injuries.		75 - MJT - 75 Mount Joy Township	1	7

Only REVIEWED incidents included.

EMERGENCY REPORTING emergencyreparting com Doc Id 948 Page # 1

ж

DATE	INCIDENT#	ADDRESS	INCIDENT TYPE	SHIFT	ZONE	# APP.	# PERS.
11/15/2018	2018-554	2701 CRESTWYCK CIR	321 - EMS call, excluding vehicle accident with injury		75 - RT - 75 Rapho Township	1	7
11/15/2018	2018-555	Cloverleaf Rd To Route 283 W RAMP			70 - MJT - 70 Mount Joy Township	1	9
11/17/2018	2018-556	N MARKET ST			75 - MJB - 75 Mount Joy Borough	4	15
11/18/2018	2018-557	316 EMAIN ST	311 - Medical assist, assist EMS crew		75 - MJB - 75 Mount Joy Borough	3	9
11/19/2018	2018-558	316 EMAIN ST	311 - Medical assist, assist EMS crew	Active Firefighter s & Fire Police	75 - MJB - 75 Mount Joy Borough	1	2
11/19/2018	2018-559	789 EMAIN ST	131 - Passenger vehicle fire	Active Firefighter s & Fire Police	75 - MJB - 75 Mount Joy Borough	4	14
11/19/2018	2018-560	5180 OAK LEAF DR	311 - Medical assist, assist EMS crew			1	21
11/21/2018	2018-551	1314 CARMANY RD	743 - Smoke detector activation no fire - unintentional Police		1	6	
11/21/2018	2018-562	35 TRAIL RD N	111 - Building fire	Active Firefighter s & Fire Police	75 - MJT - 75 Mount Joy Township	2	16
11/21/2018	2018-563	433 FLORIN AVE	311 - Medical assist, assist EMS crew	Active Firefighter s & Fire Police	75 - MJB - 75 Mount Joy Borough	3	17
11/22/2018	2018-564	13 LANCASTER EST	412 - Gas leak (natural gas or LPG)	Active Firefighter s & Fire Police	75 - RT - 75 Rapho Township	4	24

Only REVIEWED incidents included

EMERGENCY emergencyreporting com Doc Id: 948 Page # 2

DATE	INCIDENT #	ADDRESS	INCIDENT TYPE	SHIFT	ZONE	# APP.	# PERS,
11/22/2018	2018-565	152 SFIFTH ST	111 - Building fire	Active Firefighter s & Fire Police	80 - CLB - 80 Columbia Borough	2	20
11/22/2018	2018-566	40 SPRINGVILLE RD	111 - Building fire	Active Firefighter s & Fire Police	75 - MJB - 75 Mount Joy Baraugh	5	30
11/22/2018	2018-567	4265 GREEN PARK DR	736 - CO detector activation due to malfunction	Active Firefighter s & Fire Police	75 - RT - 75 Rapho Township	4	16
11/23/2018	2018-568	2417 BOSSLER RD	111 - Building fire		70 - WDT - 70 West Donegal Township	1	8
11/23/2018	2018-569	27 EMAIN ST	251 - Excessive heat, scorch burns with no ignition		75 - MJB - 75 Mount Joy Borough	3	7
11/23/2018	2018-570	216 PINKERTON RD	311 - Medical assist, assist EMS crew	Active Firefighter s & Fire Police	75 - MJB - 75 Mount Joy Borough	3	9
11/23/2018	2018-571	225 WATERS EDGE DR	651 - Smoke scare, odor of smoke	Active Firefighter s & Fire Police	75 - MJB - 75 Mount Joy Borough	3	12
11/24/2018	2018-572	332 CHERRY ST	111 - Building fire		60 - CLB - 80 Columbia Borough	1	9
11/24/2018	2018-573	3647 MEADOW VIEW RD	360 - Water & ice-related rescue, other		27 - RT - 27 Rapho Township	5	16
11/24/2018	2018-574	300 Merchant AVE	550 - Public service assistance, other	Active Firefighter s & Fire Police	75 - MJB - 75 Mount Joy Borough	1	7
11/25/2018	2018-575	27 EMAIN ST	210 - Overpressure rupture from steam, other		75 - MJB - 75 Mount Joy Borough	3	6
11/25/2018	2018-576	816 EMAIN ST	521 - Water evacuation		75 - MJB - 75 Mount Joy Borough	2	8

Only REVIEWED incidents included.

EMERGENCY REPORTING emergencyreporting com Doc Id: 948 Page # 3

DATE	INCIDENTI#	ADDRESS	INCIDENT TYPE	SHIFT	ZONE	# APP.	# PERS
11/25/2018	2018-577	120 LUMBER ST	113 - Cooking fire, confined to container		75 - MJB - 75 Mount Joy Barough	3	16
11/26/2018	2018-578	366 NESBENSHADE RD	324 - Motor vehicle accident with no injuries.	Active Firefighter s & Fire Police	75 - RT - 75 Rapho Township	3	12
11/27/2018	2018-579	ROUTE 230	324 - Motor vehicle accident with no injuries.		75 - RT - 75 Rapho Township	3	12
11/28/2018	2018-580	S ANGLE ST	551 - Assist police or other governmental agency	Active Firefighter s & Fire Police	75 - MJB - 75 Mount Joy Borough	2	2
11/29/2018	2018-581	802 HARVESTVIEW N	113 - Cooking fire, confined to container	Active Firefighter s & Fire Police	75 - MJB - 75 Mount Joy Borough	2	27
11/30/2018	2018-582	553 WMAIN ST	352 - Extrication of victim(s) from vehicle		75 - MJB - 75 Mount Joy Borough	3	14
11/30/2018	2018-584	330 E MAIN ST	352 - Extrication of victim(s) from vehicle		75 - MJB - 75 Mount Joy Borough	4	12

TOTAL # INCIDENTS: 42

Only REVIEWED incidents included.



Mount Joy, PA

This report was generated on 12/2/2018 2:21:08 PM

Total Incidents per Personnel for Date Range

Personnel: All Personnel | Sort By: Personnel | Start Date: 11/01/2018 | End Date: 11/30/2018

Bradley, Terry L 8 17.78 % Brandt, Mason J 114 31.11 % Breinich, Stephen D 11 24.44 % Breinich, Stephen D 11 24.44 % Browne, Tristan J 3 6.67 % Broome, Tristan J 3 6.67 % Ceron, Alejandro J 16 35.56 % Caron, Khrystian L 27 60.00 % Calvin, Philip, A 13 28.89 % Colvin, Philip, A 15 33.33 % Colvin, Enditor, J 16 33.33 % DeCarlo, Elissa Michelle 6 13.33 % DeCarlo, Elissa Michelle 6 13.33 % Dennis, Zachary, S 10 22.22 % Gardill, Ryan, J 13 28.89 % George, Theodore S 9 20.00 % Galn, Matt S 20 44.44 % Hall, William A 11 24.44 % Hall, William A 11 24.44 % Hall, William A 11 24.44 % Hall, William A 11	PERSONNEL	COUNT	PERCENTAGE
Brands. Mason.J 14 31.11 % Breinich. Stephen.D 111 24.44 % Breinich. Stephen.D 3 6.67 % Breneman. Alisa M 5 11.11 % Broome. Tristan.J 3 6.67 % Ceron. Alejandro.J 16 35.56 % Carly. Samuel W 13 28.69 % Calvin. Philip.A 15 33.33 % Crippen. Robert Scott 19 42.22 % Decarlo. Elissa Michelle 6 13.33 % Dennis, Zachary S 10 22.22 % Gardill. Ryan.J 13 28.89 % Gardill. Ryan.J 9 20.00 % Gardill. Ryan.J 11 24.44 % Hall William A 111 24.44 % Hall. William A 11 24.44 % Johns.Lawart R 14 31.11 % Johns.games.M 10 22.2	Bradley Jr., Timothy D	5	11.11 %
Breinich, Stephen D 11 24.44 % Breile, Jasmine K 3 6.67 % Braneman, Alisa M 6 11.11 % Broome, Tristan J 3 6.67 % Caron, Alejandro J 16 35.56 % Caron, Alejandro J 16 35.56 % Caron, Khrystian L 27 60.00 % Calxis, Samuel W 13 28.89 % Calvin, Philip A 15 33.33 % Crippen, Robert Scott 19 42.22 % DeCarlo, Elissa Michelle 6 13.33 % Caron, Linsson A 8 17.76 % Sacrill, Ryan J 13 28.89 % Gaorge , Theodore S 9 20.00 % dalth, William A 11 24.44 % fall, William A 111 24.44 % fareneisen, Curtis L 9 20.00 % dunt, Brock D 5 11.11 % Johns, Staven M 10 22.22 % Golns, Lawes M 26 57.78 % Johns, Staven M 10	Bradley, Terry L	8	17.78 %
Breije. Jasmine K 3 6.67 % Breneman. Alisa M 5 11.11 % Broome. Tristan J 3 6.67 % Ceron. Alejandro J 16 35.56 % Ceron. Khrystian L 27 60.00 % Clark. Samuel W 13 28.89 % Colvin. Philip A 15 33.33 % Colvin. Philip A 16 15.22 % DeCarlo. Elissa Michelle 6 13.33 % Decarlo. Elissa Michelle 6 13.33 % Decarlo. Elissa Michelle 6 13.33 % Densis, Zachary S 10 22.22 % Sacrill. Ryan J 3 28.89 % George., Theodore S 9 20.00 % Gohn. Matt S 20 44.44 % tall	Brandt, Mason J	14	31.11 %
Breneman. Alisa M 5 11.11 % Broome. Tristan J 3 6.67 % Ceron. Alejandro J 16 35.56 % Ceron. Khrystian L 27 60.00 % Clark, Samuel W 13 28.89 % Colvin. Philip A 15 33.33 % Crippen. Robert Scott 19 42.22 % DeCarlo. Elissa Michelle 6 13.33 % Gardill, Ryan J 13 28.89 % Sardill, Ryan J 13 28.89 % George., Theodore S 9 20.00 % George., Theodore S 9 20.00 % dahm, Brett R 14 31.11 % terreisen. Curtis L 9 20.00 % Johns. James M 26 57.78 % Johns. James M 10 22.22 % Sanoff. William M 19 42.22 % Kanoff, William M	Breinich, Stephen D	11	24.44 %
Broome. Tristan J 3 6.67 % Ceron. Alejandro J 16 35.66 % Ceron. Khrystian L 27 60.00 % Cark. Samuel W 13 28.89 % Colvin. Philip A 15 33.33 % Crippen. Robert Scott 19 42.22 % DeCarlo. Elissa Michelle 6 13.33 % Decarlo. Elissa Michelle 6 13.33 % Densis. Zachary S 10 22.22 % Gardill. Ryan J 13 28.89 % Seorge Theodore S 9 20.00 % Gahn. Matt S 20 44.44 % Hall. William A 11 24.44 % Hall. William A 10 22.22 % Schnf. Milliam M 19 42.22 % Johns. James M 26	Brelje, Jasmine K	3	6.67 %
Ceron. Alejandro.J 16 35.56 % Ceron. Khrystian L 27 60.00 % Clark, Samuel W 13 28.89 % Colvin. Philip A 15 33.33 % Crippen. Robert Scott 19 42.22 % DeCarlo. Elissa Michelle 6 13.33 % Dennis, Zachary S 10 22.22 % Bardill, Ryan J 3 28.89 % George. Theodore S 9 20.00 % Gohn, Matt S 20 44.44 % Hall, William A 11 24.44 % Hall, William A 11 24.44 % Harler, Scott D 5 11.11 % Johns, Cameron B 10 22.22 % Johns, James M 26 57.78 % Johns, Steven M 10 22.22 % Kanoff, William T 3 6.67 % Kanoff, William K 5 11.11 % Leid, Zachary 9 20.00 % Uzz Voh R 7 15.56 % Mextar, Matthew T 5 11.11 % <	Breneman, Alisa M	5	11.11 %
Ceron. Khrystian L 27 60.00 % Clark. Samuel W 13 28.89 % Calvin, Philip. A 15 33.33 % Crippen. Robert Scott 19 42.22 % DeCarlo. Elissa Michelle 6 13.33 % Dennis, Zachary S 10 22.22 % Earley, Jason A 8 17.78 % Gardill, Ryan J 13 28.89 % George_Theodore S 9 20.00 % Gohn. Matt S 20 44.44 % Hall. William A 11 24.44 % Hall. William A 11 24.44 % Hall. Milliam A 11 24.44 % Hall. William A 11 24.44 % Hall. William A 11 24.44 % Haum, Brett R 14 31.11 % Johns. James M 26 57.78 % Johns. James M 26 57.78 % Johns. Steven M 10 22.22 % Kanoff, William M 19 42.22 % Kanoff, William T 5 11.11 %	Broome, Tristan J	3	6.67 %
Clark. Samuel W 13 28.89 % Colvin. Philip A 15 33.33 % Crippen. Robert Scott 19 42.22 % DeCarlo. Elissa Michelle 6 13.33 % Dennis. Zachary S 10 22.22 % Farley. Jason A 8 17.78 % Gardill. Ryan J 13 28.89 % George. Theodore S 9 20.00 % Gohn. Matt S 20 44.44 % Hall. William A 11 24.44 % Hall. William A 11 24.44 % Hall. William A 11 24.42 % Hall. William A 11 24.42 % Harm. Brett R 14 31.11 % Johns. Cameron B 10 22.22 % Kanoff. William M 19 42.22 % Kanoff. William M 19 42.22 % Kanoff. William T 3 6.67 % Kratz, Mathew T 5 11.11 % eid. Zachary 9 20.00 % uzz, John R 7 15.56 %	<u>Ceron, Alejandro J</u>	16	35.56 %
Colvin. Philip.A 15 33.33 % Crippen. Robert Scott 19 42.22 % DeCarlo, Elissa Michelle 6 13.33 % Dennis. Zachary.S 10 22.22 % Sardill, Ryan,J 13 28.89 % Gardill, Ryan,J 13 28.89 % George. Theodore S 9 20.00 % Gohn. Matt S 20 44.44 % tall, William A 11 24.44 % tall, Brock D 5 11.11 % Johns. Steven M 10 22.22 % Ganoff, William M 19 42.22 % Ganoff, William M 19 42.22 % Ganoff, William M 19 20.00 % utz, John R 7 15.66 %	Ceron, Khrystian L	27	60.00 %
Crippen. Robert Scott 19 42.22 % DeCarlo. Elissa Michelle 6 13.33 % Dennis, Zachary S 10 22.22 % Earley. Jason A 8 17.78 % Gardill. Ryan, J 3 28.89 % George. Theodore S 9 20.00 % Gohn. Matt S 20 44.44 % Hall, William A 11 24.44 % Hall, William A 11 24.44 % Ham, Brett R 14 31.11 % Herneisen, Curtis L 9 20.00 % Johns, James M 26 57.78 % Johns, Steven M 10 22.22 % Kanoff, William M 19 42.22 % Kanoff, William T 3 6.67 % Leid, Brian K 5 11.11 % Leid, Zachary 9 20.00 % Jutz, John R 7 15.56 % McScarty, Alan J 1 2.22 % Mentzer, Jr., Brian K 8 17.78 % Musser, Matthew, L 17 37.78 % <	Clark, Samuel W	13	28.89 %
DeCarlo. Elissa Michelle 6 13.33 % Dennis. Zachary S 10 22.22 % Earley. Jason A 8 17.78 % Gardill. Ryan J 13 28.89 % Seorge., Theodore S 9 20.00 % Gohn, Matt S 20 44.44 % Hall, William A 11 24.44 % Hall, Steven B 10 22.22 % Johns, Cameron B 10 22.22 % Sanoff, William M 19 42.22 % Sanoff, William M 19 42.22 % Sanoff, William M 1 2.22 % Manoff, William I 1 2.22 %	Colvin, Philip A	15	33.33 %
Dennis, Zachary S 10 22.22 % Farley, Jason A 8 17.78 % Gardill, Ryan, J 13 28.89 % George, Theodore S 9 20.00 % Gohn, Matt S 20 44.44 % Hall, William A 11 24.44 % Hall, William A 11 24.44 % Hamm, Brett R 14 31.11 % Herneisen, Curtis L 9 20.00 % Johns, Steven B 10 22.22 % Johns, James M 26 57.78 % Johns, Steven M 10 22.22 % Kanoff, William T 3 6.67 % Kratz, Matthew T 5 11.11 % Leid, Brian K 5 11.11 % Leid, Zachary 9 20.00 % Lutz, John R 7 15.56 % Mentzer, Jr., Brian K 8 17.78 % Wesser, Matthew, L 3 6.67 % Qurcell Jr, Robert E 17 37.78 % Othermel, David L 1 2.22 % <	Crippen, Robert Scott	19	42.22 %
Farley, Jason A 8 17.78 % Gardill, Ryan J 13 28.89 % George , Theodore S 9 20.00 % Gohn, Matt S 20 44.44 % Hall , William A 11 24.44 % Hall , William A 11 24.44 % Ham, Brett R 14 31.11 % Herneisen, Curtis L 9 20.00 % Johns, Cameron B 10 22.22 % Johns, Steven M 10 22.22 % Johns, Steven M 10 22.22 % Kanoff, William M 19 42.22 % Kanoff, William M 19 42.22 % Kanoff, William M 19 42.22 % Kanoff, William T 3 6.67 % Kratz, Matthew T 5 11.11 % Leid, Brian K 5 11.11 % Leid, John R 7 15.56 % McCarty, Alan J 1 2.22 % Mentzer Jr., Enian K 8 17.78 % Purcel Jr., Robert F 17 37.78 %	DeCarlo, Elissa Michelle	6	13.33 %
Gardill, Ryan J 13 28.89 % George , Theodore S 9 20.00 % Gohn, Matt S 20 44.44 % Hall , William A 11 24.44 % Hall , William A 11 24.44 % Hamm, Brett R 14 31.11 % Herneisen, Curtis L 9 20.00 % Hunt, Brock D 5 11.11 % Johns, Cameron B 10 22.22 % Johns, Steven M 10 22.22 % Kanoff, William M 19 42.22 % Kanoff, William T 3 6.67 % Kratz, Matthew T 5 11.11 % _eid, Brian K 5 11.11 % _eid, Lran K 5 11.11 % _eid, Lran K 5 11.11 % _eid, Lran K 5 11.11 % _eid, Brian K 5 11.11 % _eid, Brian K 5 11.11 % _eid, Brian K 1 2.22 % Mentzer Jr., Brian K 8 17.78 % Muss	Dennis, Zachary S	10	22.22 %
George, Theodore S 9 20.00 % Gohn, Matt S 20 44.44 % Hall, William A 11 24.44 % Hall, William A 11 24.44 % Hamm, Brett R 14 31.11 % Herneisen, Curtis L 9 20.00 % Hunt, Brock D 5 11.11 % Johns, Cameron B 10 22.22 % Johns, Steven M 10 22.22 % Kanoff, William M 19 42.22 % Kanoff, William T 3 6.67 % Kanoff, William T 5 11.11 % _eid, Zachary 9 20.00 % _utz, John R 7 15.56 % Musser, Matthew L 3 6.67 % Querty, Alan J 1 2.22 % Mentzer Jr., Brian K 8 17.78 % Musser, Matthew L 3 6.67 % Sothermel, David L 1 2.22 % Sothermel, Thomas D 19 42.22 % Scheafter II, Gary D 7 15.56 % <td>Farley, Jason A</td> <td>8</td> <td>17.78 %</td>	Farley, Jason A	8	17.78 %
Gohn, Matt S 20 44.44 % Hall, William A 11 24.44 % Hamm, Brett R 14 31.11 % Herneisen, Curtis L 9 20.00 % Hunt, Brock D 5 11.11 % Johns, Cameron B 10 22.22 % Johns, Steven M 10 22.22 % Johns, Steven M 10 22.22 % Kanoff, William M 19 42.22 % Kanoff, William I 3 6.67 % Kratz, Matthew T 5 11.11 % _eid, Brian K 5 11.11 % _eid, Zachary 9 20.00 % _uzz, John R 7 15.56 % McCarty, Alan J 1 2.22 % Mentzer Jr., Brian K 3 6.67 % Surcell Jr, Robert F 17 37.78 % Musser, Matthew L 3 6.67 % Surcell Jr, Robert F 17 37.78 % Sothermel, David L 1 2.22 % Scheardfer II, Gary D 7 15.56 % </td <td><u>Gardill, Ryan J</u></td> <td>13</td> <td>28.89 %</td>	<u>Gardill, Ryan J</u>	13	28.89 %
Hall, William A 11 24.44 % Hamm, Brett R 14 31.11 % Herneisen, Curtis L 9 20.00 % Hunt, Brock D 5 11.11 % Johns, Cameron B 10 22.22 % Johns, James M 26 57.78 % Johns, Steven M 10 22.22 % Kanoff, William M 19 42.22 % Kanoff, William T 3 6.67 % Karatz, Matthew T 5 11.11 % _eid, Brian K 5 11.11 % _eid, Zachary 9 20.00 % _utz, John R 7 15.56 % McCarty, Alan J 1 2.22 % Mentzer Jr., Brian K 3 6.67 % Surcell Jr, Robert F 17 37.78 % Rothermel, David L 1 2.22 % Scheaffer II, Gary D 7 15.56 %	George , Theodore S		20.00 %
Hamm, Brett R 14 31.11 % Herneisen, Curtis L 9 20.00 % Hunt, Brock D 5 11.11 % Johns, Cameron B 10 22.22 % Johns, Steven M 26 57.78 % Johns, Steven M 10 22.22 % Kanoff, William M 19 42.22 % Kanoff, William T 3 6.67 % Kanoff, William T 5 11.11 % _eid, Brian K 5 11.11 % _eid, Jarian K 5 11.11 % _eid, Zachary 9 20.00 % _utz, John R 7 15.56 % Mentzer Jr., Brian K 3 6.67 % Venzel, Jan S D 1 2.22 % Kothermel, David L 1 2.22 % Scheaffer II, Gary D 7 15.56 %	Gohn, Matt S	20	44.44 %
Herneisen, Curtis L 9 20.00 % Hunt, Brock D 5 11.11 % Johns, Cameron B 10 22.22 % Johns, Steven M 26 57.78 % Johns, Steven M 10 22.22 % Kanoff, William M 19 42.22 % Kanoff, William T 3 6.67 % Kanoff, William T 5 11.11 % Leid, Brian K 5 11.11 % Leid, Zachary 9 20.00 % Lutz, John R 7 15.56 % McCarty, Alan J 1 2.22 % Kanster, Matthew L 3 6.67 % Purcell Jr. Robert F 17 37.78 % Rothermel, David L 1 2.22 % Scheaffer II, Gary D 19 42.22 %	Hall , William A	**************************************	24.44 %
Hunt, Brock D 5 11.11 % Johns, Cameron B 10 22.22 % Johns, James M 26 57.78 % Johns, Steven M 10 22.22 % Kanoff, William M 19 42.22 % Kanoff, William M 19 42.22 % Kanoff, William T 3 6.67 % Kratz, Matthew T 5 11.11 % _eid, Brian K 5 11.11 % _eid, Brian K 5 11.11 % _eid, Zachary 9 20.00 % _utz, John R 7 15.56 % McCarty, Alan J 1 2.22 % Mentzer Jr., Brian K 8 17.78 % Purcell Jr. Robert E 17 37.78 % Rothermel, David L 1 2.22 % Scheaffer II, Gary D 19 42.22 % Scheaffer II, Gary D 7 15.56 %	Hamm, Brett R	- ************************************	31.11 %
Johns, Cameron B 10 22.22 % Johns, James M 26 57.78 % Johns, Steven M 10 22.22 % Kanoff, William M 19 42.22 % Kanoff, William T 3 6.67 % Kratz, Matthew T 5 11.11 % _eid, Brian K 5 11.11 % _eid, Zachary 9 20.00 % _utz, John R 7 15.56 % McCarty, Alan J 1 2.22 % Mentzer Jr., Brian K 8 17.78 % Qurcell Jr, Robert E 17 37.78 % Rothermel, David L 1 2.22 % Kothermel, Thomas D 19 42.22 %	Herneisen, Curtis L	8. Male daalaanse et soore die eerste oorde o	20.00 %
Johns, James M 26 57.78 % Johns, Steven M 10 22.22 % Kanoff, William M 19 42.22 % Kanoff, William T 3 6.67 % Kratz, Matthew T 5 11.11 % _eid, Brian K 5 11.11 % _eid, Zachary 9 20.00 % _utz, John R 7 15.56 % McCarty, Alan J 1 2.22 % Mentzer Jr., Brian K 8 17.78 % Purcell Jr, Robert F 17 37.78 % Rothermel, David L 1 2.22 % Kothermel, Thomas D 19 42.22 % Kothermel, Thomas D 7 15.56 %	Hunt, Brock D	5	11.11 %
Johns, Steven M 10 22.22 % Kanoff, William M 19 42.22 % Kanoff, William T 3 6.67 % Kratz, Matthew T 5 11.11 % _eid, Brian K 5 11.11 % _eid, Zachary 9 20.00 % _utz, John R 7 15.56 % McCarty, Alan J 1 2.22 % Mentzer Jr., Brian K 8 17.78 % Purcell Jr, Robert E 17 37.78 % Rothermel, David L 1 2.22 % Scheaffer II, Gary D 19 42.22 %	Johns, Cameron B		22.22 %
Kanoff, William M 19 42.22 % Kanoff, William T 3 6.67 % Kratz, Matthew T 5 11.11 % _eid, Brian K 5 11.11 % _eid, Zachary 9 20.00 % _utz, John R 7 15.56 % McCarty, Alan J 1 2.22 % Mentzer Jr., Brian K 8 17.78 % Qurcell Jr, Robert F 17 37.78 % Rothermel, David L 1 2.22 % Rothermel, Thomas D 19 42.22 % Scheaffer II, Gary D 7 15.56 %	Johns, James M	26	57.78 %
Kanoff, William T 3 6.67 % Kratz, Matthew T 5 11.11 % _eid, Brian K 5 11.11 % _eid, Zachary 9 20.00 % _utz, John R 7 15.56 % McCarty, Alan J 1 2.22 % Mentzer Jr., Brian K 8 17.78 % Purcell Jr, Robert F 17 37.78 % Rothermel, David L 1 2.22 % Rothermel, Thomas D 19 42.22 % Scheaffer II, Gary D 7 15.56 %	Johns, Steven M	10	22.22 %
Kratz, Matthew T 5 11.11 % _eid, Brian K 5 11.11 % _eid, Zachary 9 20.00 % _utz, John R 7 15.56 % McCarty, Alan J 1 2.22 % Mentzer Jr., Brian K 8 17.78 % Musser, Matthew L 3 6.67 % Purcell Jr, Robert F 17 37.78 % Rothermel, David L 1 2.22 % Rothermel, Thomas D 19 42.22 % Scheaffer II, Gary D 7 15.56 %	Kanoff, William M	19	42.22 %
Leid, Brian K 5 11.11 % Leid, Zachary 9 20.00 % Lutz, John R 7 15.56 % McCarty, Alan J 1 2.22 % Mentzer Jr., Brian K 8 17.78 % Musser, Matthew L 3 6.67 % Purcell Jr, Robert F 17 37.78 % Rothermel, David L 1 2.22 % Scheaffer II, Gary D 7 15.56 %	Kanoff, William T	**************************************	6.67 %
Leid. Zachary 9 20.00 % Lutz, John R 7 15.56 % McCarty, Alan J 1 2.22 % Mentzer Jr., Brian K 8 17.78 % Musser, Matthew L 3 6.67 % Purcell Jr, Robert F 17 37.78 % Rothermel, David L 1 2.22 % Scheaffer II, Gary D 7 15.56 %	Kratz, Matthew T	5	11.11 %
Lutz, John R 7 15.56 % McCarty, Alan J 1 2.22 % Mentzer Jr., Brian K 8 17.78 % Musser, Matthew L 3 6.67 % Purcell Jr, Robert F 17 37.78 % Rothermel, David L 1 2.22 % Scheaffer II, Gary D 7 15.56 %	<u>_eid, Brian K</u>	5	11.11 %
McCarty. Alan J 1 2.22 % Mentzer Jr., Brian K 8 17.78 % Musser, Matthew L 3 6.67 % Purcell Jr, Robert F 17 37.78 % Rothermel, David L 1 2.22 % Scheaffer II, Gary D 7 15.56 %	<u>eid. Zachary</u>	9	20.00 %
McCarty. Alan J 1 2.22 % Mentzer Jr Brian K 8 17.78 % Musser, Matthew L 3 6.67 % Purcell Jr. Robert F 17 37.78 % Rothermel, David L 1 2.22 % Scheaffer II, Gary D 7 15.56 %	Lutz, John R	7	15.56 %
Mentzer Jr., Brian K 8 17.78 % Musser, Matthew L 3 6.67 % Purcell Jr, Robert F 17 37.78 % Rothermel, David L 1 2.22 % Rothermel, Thomas D 19 42.22 % Scheaffer II, Gary D 7 15.56 %	McCarty, Alan J	1	
Musser, Matthew L 3 6.67 % Purcell Jr, Robert F 17 37.78 % Rothermel, David L 1 2.22 % Rothermel, Thomas D 19 42.22 % Scheaffer II, Gary D 7 15.56 %	Mentzer Jr., Brian K	8	and the second se
Purcell Jr. Robert F 17 37.78 % Rothermel, David L 1 2.22 % Rothermel, Thomas D 19 42.22 % Scheaffer II, Gary D 7 15.56 %	Ausser, Matthew L	3	
Rothermel, David L12.22 %Rothermel, Thomas D1942.22 %Scheaffer II, Gary D715.56 %	Purcell Jr. Robert F	17	
Rothermel, Thomas D 19 42.22 % Scheaffer II, Gary D 7 15.56 %	Rothermel, David L	1	· · · · · · · · · · · · · · · · · · ·
Scheaffer II. Gary D 7 15.56 %	Rothermel, Thomas D	19	and with the second data and the second s
	Scheaffer II, Gary D	7	a de la serie de la companya de la c
	Shank . Leo L	2	4.44 %

Includes incidents where personnel responded to on or off an apparatus. Only REVIEWED incidents included.



×

PERSONNEL	COUNT	PERCENTAGE
Shellenberger, Nolan G	3	6.67 %
Shelton, Edward J	8	17.78 %
Smith Jr., Joseph W	1	2.22 %
Smith, Benjamin D	3	6.67 %
Smith, William E	14	31.11 %
Toepke, Nathaniel G	11	24.44 %
Waltemyer, Gaige X	1	2.22 %
Wilber, John K	7	15.56 %
Wittle, Andrew L	15	33.33 %
Wittle, Glenn L	2	4.44 %
Zink, James E	11	24.44 %
Zink. Samuel E	5	11.11 %
Sum of Individual Responses	477	
Total Incidents for Date Range	45	

Includes incidents where personnel responded to on or off an apparatus. Only REVIEWED incidents included,

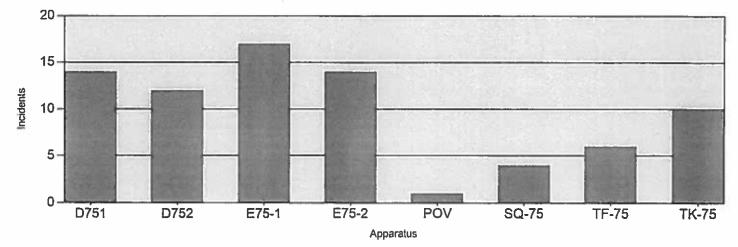


Mount Joy, PA

This report was generated on 12/2/2018 2:19:55 PM

Incident Count per Apparatus for Date Range

Start Date: 11/01/2018 | End Date: 11/30/2018



APPARATUS	# of INCIDENTS
D751	14
D752	12
E75-1	17
E75-2	14
POV	1
SQ-75	4
TF-75	6
TK-75	10
	- CA 5725 BYA X670 CR 41

Canceled apparatus (per the THIS APPARATUS WAS CANCELLED checkbox on Basic Info 4) not included. Only REVIEWED incidents included.



×

Mount Joy, PA

This report was generated on 12/2/2018 2:18:46 PM

Incident Count with Man-Hours per Zone for Date Range

Start Date: 11/01/2018 | End Date: 11/30/2018

ZONE	INCIDENT COUNT	MAN-HOURS
27 - RT - 27 Rapho Township	1	10:15
67 - EHT - 67 East Hempfield Township	1	5:22
70 - MJT - 70 Mount Joy Township	3	4:10
70 - WDT - 70 West Donegal Township	3	3:35
74 - EZB - 74 Elizabethtown Borough	1	0:00
75 - EDT - 75 East Donegal Township	3	4:35
75 - MJB - 75 Mount Joy Borough	18	66:25
75 - MJT - 75 Mount Joy Township	3	15:13
75 - RT - 75 Rapho Township	9	18:49
76 - WHT - 76 West Hempfield Township	1	0:00
80 - CLB - 80 Columbia Borough	2	7:51
TOTAL	45	136:15

NOTE that this report takes into consideration ONLY those Personnel that are associated with an Apparatus, and that only Reviewed incidents are included in the counts.



 \mathbf{X}

Mount Joy, PA

This report was generated on 12/2/2018 2:17:54 PM

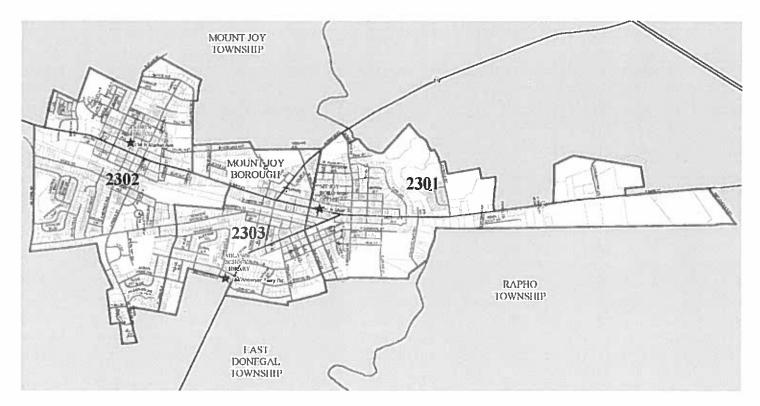
.osses for Date Range Start Date: 11/01/2018 | End Date: 11/30/2018

	TOTAL INCH	DENTS	TOTAL PROPERTY LOSS	TOTAL CONTENT	TOTAL LOSSES	AVERAGE		
	5		\$7,500.00	\$1,625.00	\$9,125.00	\$1,825.00		
NCIDENT NUMBER	DATE		Incident Type	PROPERTY LOSS	CONTEN	TLOSS	TOTAL	% of Total
2018-559	11/19/2018		131 - Passenger vehicle fire	\$6,000.00		\$0.00	\$6,000.00	65.751
2018-566	11/22/2018	111 - Building fire		\$0.00	\$125.00		\$125.00	1.379
2018-569	11/23/2018	251 - Excessive heat, scorch burns with no ignition		\$0.00		\$500.00	\$500.00	5.48%
2018-577	11/25/2018	113 - Co	ooking fire, confined to container	\$0.00		\$500.00	\$500.00	5.48%
2018-581	11/29/2018	113 - Co	ooking fire, confined to container	\$1,500.00		\$500.00	\$2,000.00	21,92%

Only REVIEWED incidents included







December 1, 2018 to December 31, 2018 – Mount Joy Borough Only

Dayshift truck in service every day about 0620 until 1840.

Nightshift truck in service every day about 1820 until 0640.

Total calls: 53

SVEMS Mount Joy unit:

Class 1 – 24

Class 2 – 4

Class 3 – 17

Total patients not transported - 17

Covered by another SVEMS unit:

77-6 class 3, Mount Joy unit on another call. Patient signed AMA

77-2 class 1, Mount Joy unit in Elizabethtown. Patient transported.

77-6 class 2, Mount Joy unit on another call. Cancelled prior to arriving by patient.

Total – 45

Covered call by outside unit:

86-2 class 1, Mount Joy unit on Routine. Patient transported.

86-2, class 3, Mount Joy unit on Routine. Patient transported.

86-1 class 1, Mount Joy unit on another call. Patient transported.

86-2 class 1, Mount Joy unit on another call. Patient transported.

86-2 class 1, Mount Joy unit on a call in WHT. Patient signed AMA.

86-1 class 1, Mount Joy unit on a call in Elizabethtown. Patient signed AMA.

86-2 class 1, Mount Joy unit on a call in Rapho. Patient transported.

86-2 class 1, Mount Joy unit on another call. Patient transported.

Highlights:

SVEMS worked with the Mount Joy Boro Police and one of our supplies to obtain 6 first aide packs and the all the supplies to be placed in the police cars.

SVEMS is working with the Blueprints Addiction Recovery Second Chance Program. The Elizabethtown police and Northern Regional Police invited all EMS companies to participate and as of now, SVEMS is the only EMS company putting time and effort into the program with the police departments. SVEMS has contacted multiple police departments to see if they are willing to participate and at this time, Manhiem Boro Police have joined the program. SVEMS expects more responses from the police departments. SVEMS is willing to call the Social Workers for the police departments. Feedback will be provided as the information is processed.

Mount Joy Borough EMA

11- 2

SITUATION REPORT	INCIDENT MOUNT JOY EMA REPORT	OPERATIONAL PERIOD	REPORTING UNIT	FORM – ICS 209 -Short
The feller in renewle en	- Aluthian Frank A4100			

The following reports on activities from 11/26

• CURRENT SITUATION

- o EMA Staff training program continues
- o Reviewing 2018 EOP and NARM
- o Development of plans for common natural disaster response.
- Finalizing an end of the year uniform order.
- o Working with LEMA on receiving PEMA Basic Certification, application was sent in February of 2017.
- o Setting up meeting after the holidays with a potential new member.

o CRITICAL ISSUES ACTION ITEM, EMA Staff:

- o Exercise EOC Checklists and all digital capabilities of EOC
- o All Staff maintain and review MJY EOP and PEMA directives and continue FEMA Course work
- o Practice setup at other EOC's
- 2018 MJY EOP and NARM drafts still need to be review and finalized, have not received any input back from Public Safety Committee or Council. If there are no changes, please advise so I can finalize a draft to present to council for adoption.

o **ACCOMPLISHMENTS**

- o 2 iPads have been received and are in the process of being set-up
- o Discussed 5K routes with Paula's School of Baton.

o PLANNED ACTIVITIES

- o Continue test flights of EMC checklist
- o Refine active staff assignments (sheltering, tech support, admin, logistics, engineering, communications)
- o Reaching out to local churches to update our warming shelter list

o TRAINING REPORT

- Looking at the potential of hosting required classes for certifications, currently classes are sparse.
- Working with Lancaster County Hazmat to sponsor a training/show and tell for all entities to attend to demonstrate their drone capabilities.
- Upcoming Training Opportunities (Please advise if interested)
 - HAM Radio Class- January 26-27th in Shrewsberry
 - G-290 Class- February 12-13th in Montgomery County
 - HAM Radio Class- Starting- February 23rd -24th in Fivepointville
 - G-235 Class- April 23-24th in Crawford County.
 - G-290 Class- May7-8th in Allegheny County

EMA Meeting Dates

- Meet and Great with LEMA is scheduled for January 8th @ 1900 or January 9th @ 1000.
- 2019 Meeting dates have not been released by county.

FOR OFFICIAL USE ONLY // FOUO Policy

In the interest of control of For Official Use Only // FOUO information those members who have not been active, have been and will continue to be purged from some of the email we forward.

	to be purged i	Tour pound of t		man we forward.
Position / Name	DATE	TIME		DISTRIBUTION:
MJY EMA Coordinator / Matthew Kratz	12/16/2018	1333		EMA
Matthew Kratz				Borough Manager
Manner			•	Public Safety Committee
			•	Borough Council



MOUNT JOY BOROUGH COUNCIL REPORT FOR DECEMBER 2018 ACTIVITIES

DESIGN

10-1

• East MSMJ display window is now booked out **SEPTEMBER 2019** with Mount Joy artists.

PROMOTION

- December 01 Winterfest
 - o 29 vendors, 14 coupon vendors
 - 4 musical acts
 - Estimated 1000 people attending event. Rain ended 4:05pm started 7:15pm.
- January 25/26, 2019 Festival of the Arts (NEW EVENT)
- February 22/23, 2019 Chocolate Walk & Wine Tasting

ORGANIZATION

- Focused on year-end closing work & 2019 planning.
- Reworked entire MSMJ budgeting process & accounting systems.

ECONOMIC DEVELOPMENT

- Good Prophets Vape Shop opened up in front of the movie theater.
- Urban Design will be opening January 2019 in time for Festival of the Arts.
- Mystic Realm Artisan will be opening January 2019 in time for Festival of the Arts.
- Writing first draft of a Strategic Plan for a local non-profit. Assisting them with obtaining Board Members.
- Planning new winter event "Festival of the Arts" to bring 15-20 local artists downtown for 2 days.
- Looking for space for new business wanting to come downtown. Talking to possible non-commercial locations to change to commercial.

FUNDING ACTIVITIES

- Researching grant opportunities for early 2019.
- Pulled together details for 2 projects for grant applications.







SPONSORS

- Winterfest (2018)
 - o Members 1st Federal Credit Union = Major Sponsor
 - Union National Community Bank = Sponsor
 - Wellington Chase Apartments = Sponsor
 - Freshen Up Cleaning = Kid Train Sponsor

2019 SPONSORS

- Chocolate Walk (2019)
 - Hershey Chocolate = Product donation (2) 5lb bars chocolate
 - Weaver Nut & Candy = Product donation Choc. covered espresso beans
 - Wilbur Chocolate = Product donation Peanut Butter Meltaways
 - LANCO Federal Credit Union = Major Sponsor
 - Members 1st Federal Credit Union = Major Sponsor
 - Wellington Chase Apartments = Sponsor
- Cruisin' Cuisine Car Show (2019)
 - o LANCO Federal Credit Union = Major Sponsor
 - Members 1st Federal Credit Union = Major Sponsor
 - Wellington Chase Apartments = Sponsor
- Winterfest (2019)
 - o LANCO Federal Credit Union = Major Sponsor
 - o Members 1st Federal Credit Union = Major Sponsor
 - Wellington Chase Apartments = Sponsor
- Display Window (2018/2019)
 - o 2nd Display Window rented for 5 months in 2019







MILANOF-SCHOCK LIBRARY 1184 Anderson Ferry Road, Mount Joy, PA 17552 Tel: 717.653.1510 Fax: 717.653.4030 www.mslibrary.org

Serving East Donegal Township, Marietta Borough, Mount Joy Borough, Mount Joy Township and Rapho Township

Named BEST SMALL LIBRARY IN AMERICA by the Gates Foundation & Library Journal

		November 2018			
		arbara Basile, Exe			
second	Contributors: Kim Beach,		and have been as a second s	the second s	
NOV 2018 Statistics	2018	2018 YTD	2017	2017 YTD	2016
TOTAL CIRCULATION	13,600	174,863	13,978	172,300	14,092
Overdrive	901	9397	698	8993	645
NEW PATRONS	35	817	143	936	70
PATRON COUNT	6,698	77,112	6,648	77,033	7,740
DVD RENTALS	157	2,781	247	3,423	247
COMPUTER LOG-INS	486	7,002	556	727 9	664
WIRELESS ACCESS	483	5,531	422	4554	433
PASSPORTS	68	1,162	84	1,127	84
Community Room Rentals	3				
Test proctoring	3				
Volunteer Hours	125	1,720	169	1,795.25	181
Youth Services	Programs	Children	Teens	Adults	
Children's programming	12	130	16	112	
STEM (under 11)	5	89	9	52	
STEM (11+)	0	0		0	
Teen programs	2		20	1	
Offsite	1	247	0	23	
SRP sign-ups	1539				
1000 Books Participants	5				
Adult Programs	3	41			
STEM (adult)	1	3			
Financial Stability (HUB)	12 1/1 tutoring			13 As	sists

Executive Summary

November brings extra give and a chance to start putting our strategic plan into action by planning 2019 year. As it will be our 20th year in this building it promises to be very interesting. The Little Free Library in Marietta will be assembled by the time you read this. The Soft opening will be Thursday, December 6. To see it for yourself, visit the Old National Bank in Marietta from 10-5 weekdays and 10-1 on Saturdays. Jan will be doing Storytimes on an outreach basis at the Old National Bank on the third Mondays of the Month (January through May at this point). On the first Monday of the Month, she will be doing Storytimes at the East Donegal Municipal Building. Both will be at 10:30. She reads to the Kindergarteners on the 2nd Monday of the Month. Outreach events are a great chance to showcase new physical materials available in the library and our electronic materials available with a library card in good standing. They also may contain a book giveaway component. Depending on the event.

Personnel (Susan and Barbara)

- Kim has passed her Passport exam and is official a Passport agent.
- Staff returned their Reference scavenger hunt most did very well, reporting they learned a lot along the way
- Jan attended the Youth Services Work Day to start the planning process for summer 2019.

Community Relations (Barbara et al)

- Pop-up Library and the Donegal HUB will be at Winterfest.
- The Central PA bloodmobile was back on November 24.
- Joined the Marietta Business Association (so did Tracy) and attended our first meeting.
- Taught a class on using the library's databases
- Attended Chamber Legislative Lunch

Youth Services (Jan)

- IU-13 learning support class in to sanitize board books, puzzle pieces and sort things in the Children's Area.
- STEM Club was a physics/engineering theme with the Lancaster Science Factory.
- Had a "clean up the library pizza party" with a group from the DHS Key Club. Lots Done!
- Sensory Storytime cancelled as only one little girl, who was too shy to come in came. I will continue to schedule this program and attempt to reach this underserved community.
- Charlie Brown Thanksgiving movie and "meal" was fun, included new patrons!
- Attended the LSLC Youth Educational Services training day at the Lititz Library

Facility (Barbara)

- Found a guy to seal the sidewalks after much difficulty. This is not a cheap process. But the DIY project failed.
- We had Ober Plumbing in to replace the men's room toilet.
- Mindy and I discussed replacing the square overhead lights. The tubes we need to fill replace burned out ones will not be available much longer. I have requested ideas and a quote from Nolt Electric.
- Timbers took out our bad trees and will also do our snow removal. It will be a lot less money!

Public Relations/Promotions (Kirstin)

- WEBSITE 4800 page views in November
- CONSTANT CONTACT E-NEWS November Newsletter: Sent to 2488 people; Added 74 new contacts,
- SOCIAL MEDIA:
 - o 40+ Facebook postings 21 new likes (1321 total); created 16 separate events; promoted events.
 - o Most likes mentioned the theft of Games of Thrones DVDs which reached 2,601 people
 - o FB Event with greatest "reach" was Holiday Sale, reaching 2,700 people
 - FB Boost for ExtraGive reached 1453 people with 84 post engagements. Boost cost \$15. If only 132 people donated, that would mean that the boost didn't work?
 - o Twitter and Instagram promoted programs and educational resources.
- 6 PRESS RELEASES Distributed via news media, municipalities, and Chamber of Commerce.
- POSTERS 10
- WEBSITE: Updated December programs and created 4 new banners for the home page.
- EXTRAGIVE: Hung posters, created Banners and posted to FB and Twitter
- Updated calendars; Fall-themed bookmarks for programming, and the 2019 Book Clubs' meetings
- Created/printed books plates for "Donate a Book" at holidays
- Gathered books for new Little Free Library; added "compliments of..." stickers in each
- Helped decorate downtown planter for Extra Give and Christmas

Volunteers/Programming/Fundraising (Kim)

- Sent out thank you emails and letters to ExtraGive donors.
- Created a "Book Page Ornaments" make-and-take adult program. Will lead the program. Big sign-up numbers!
- Conceived "Make it Monday" a monthly crafting extravaganza for 2019! Planning the monthly crafts now! (NOTE: Adult programming was moved to Mondays also.)
- Please see attached fundraising schedule for 2019

January	February	March
Business mailing?	1 Patron mailing 15 Donor appreciation?	2 Green Eggs & Ham
April	Мау	June
27 Volunteer Appreciation Lunch	 X Auction mailing 4 Friends Yard Sale 10-11 Kraybill Auction 14 Chamber Mixer Here 	 1 Summer Ready Program starts 13-16 Book sale 22 Birthday Bash
July	August 17 Chamber BBQ 24 MSL Auction	September
October	November	December
X BBQ OR Passport-type event	22 Friends Gift & Book Sale22 ExtraOrdinary Give	7 WinterFest (Mount Joy)

_	
	TO DO Corporate Solicitation strategy Individual Fund drive Blueberry Sale/ 20-year Birthday Bash Auction Extra Give
	<u>FRIENDS</u> Yard Sale Book Sale Holiday Gift and Book Sale
	TO CONSIDER Corporate sponsors SRP Sponsor Begin capital campaign (ROOF) Passport type event

Mount Joy Borough

Zoning & Code Department

REPORT

To: Borough Council; Borough Manager

From: Stacie Gibbs- Zoning, Codes and Planning Administrator

Date: December 2018

Re: December 2018 Zoning, Code and Planning Report

UPDATES

• Laurel Harvest Labs: Telephone conference with Andrew Dodge and Borough Manager. Application was submitted to State in November 2018. All applications were denied, and new law suit has now been filed. Applicant is requesting an additional 90 days in which to record the plan, and applicant plans to be at Council's January meeting.

REPORT

- Conducted rental inspections.
- Filing of permits and correspondence. Filing was conducted on an almost daily basis for 2 1/2 weeks in the month of December.
- Received supplements to update Borough Code. All Borough Code books have been updated accordingly.
- Conference call with Daniel Scott of Kinsley Properties regarding parcel of vacant land (13) acres on Cornerstone Drive for potential medical office use.
- Updated pages on website for 2019.
- Prepared all invoices and 2019 rental letters for mailing after new year.
- Commenced preparation of 2018 annual reports.

MEETINGS

- Attended staff meetings.
- Attended Mount Joy Train Station bi-weekly meetings.
- Attended Council meeting.

- Met with Diana Hess, Project Manager with Ames Construction to discuss the Giant Store interior renovations. (renovations include adding additional registers and customer service area reconfiguration)
- Met with interested party regarding 14 Concord Street and potential uses.
- Met with owner of 212 N. Market Avenue to discuss construction at site for home.
- Met with owner and contractor of 610 Bailey Lane to review site plan and discuss existing easements on property for placement of shed and fence.
- Met with realtor regarding 29 New Haven Street and discussed unopened alley in rear.

TRAINING

• Webinar participation hosted by the Pennsylvania State Association of Township Supervisors: The PennDOT Pennsylvania Crash Information Tool (PCIT)- To research crash data on their roads, explore PCIT and showed users how to access local road crash data. The webinar also showed how to use crash data as part of traffic studies, safety studies, and the development of safety plans. In addition to PCIT, the webinar also showed the PennDOT Traffic Information Repository (TIR) to access traffic data.

MOUNT JOY BOROUGH-MultiSelect Permits App Date: 12/1/2018 - 12/31/2018

DECEMBER 2018 ZONING AND CONSTRUCTION PERMIT REPORT

PermitNo	App Date	Issue Date	Owner	Project Addr	Descript	Fee
Building						
Com-Use	3					
Active						
180882	12/10/2018	12/19/2018	RENT ONE LLC	15 MARIETTA AVE	New Business - Mystic Realm Artisan	\$60.00
					Total Com-Use 1	\$60.00
Inground	d Pool					
Active						
180890	12/20/2018	12/28/2018	CARRERAS EDWARD M CARRERAS MINDY	512 FLORIN AVE	New Inground pool	\$225.00
					Total Inground Pool 1	\$225.00
Res-Aite	rations					
Active 180878	12/7/2018	12/12/2018	GODSHALL MARGARET P	370 DONEGAL SPRINGS	RD Interior Alterations	6102.00
100070	12/7/2010	12/12/2010	GODSTALL PIARGARET P	370 DONEGAL SPRINGS	Total Res-Alterations 1	\$183.68
					Total Building 3	\$183.68 \$468.68
					Total building 5	\$ 1 00.00
Mechani	cal					
Res Alt.						
Active						
180885	12/19/2018	12/27/2018	FINICLE NICHOLAS R	116 NEW HAVEN ST	Oil to gas	\$65.00
					Total Res Alt. 1	\$65.00
					Total Mechanical 1	\$65.00
ROW						
Remedia						
Complete	12/20/2018	12/20/2019	SERRANO CARMEN J		remediate mechanical tee	
180888	12/20/2018		JARKOWSKY JOSEPH R JARKOWSKY WEN	669 WOOD ST	remediate mechanical tee	
180887			FRY CHARLES L III & VICTORIA F	666 WOOD ST	investigate mechanical tee	
		12,20,2010		000 11000 51	Total Remedial 3	\$0.00
					Total ROW 3	\$0.00
					TOBI ROW 5	40.00
Use						
Use						
Active						
180876	12/4/2018	12/7/2018	ZOU LANCE	85 E MAIN ST	New Business - Urban Debris	\$60.00
					Total Use 1	\$60.00
					Total Use 1	\$60.00
					2.997 - 1995 - 1997 - 1997 - 1997 - 1997 - 1997 - 1997 - 1997 - 1997 - 1997 - 1997 - 1997 - 1997 - 1997 - 1997	
P 1						
					Total Permite: 8	\$593.68

Total Permits: 8

\$593.68

MONTU	3100	7100	0100	0100
U I NOM	01.07	11.07	0107	C107
JANUARY	\$ 450.00	\$ 792.00	\$ 496.00	
FEBRUARY	\$ 1,500.00	\$ 1,196.00	\$ 837.00	
MARCH	\$ 1,268.00	\$ 4,532.00	\$ 3,729.00	
APRIL	\$ 930.00	\$ 1,190.00	\$ 2,980.80	
MAY	\$ 3,501.00	\$ 5,312.00	\$ 7,371.00	
JUNE	\$ 4,185.00	\$ 1,324.00	\$ 1,295.00	
JULY	\$ 9,363.00	\$ 3,650.00	\$10,276.00	
AUGUST	\$ 3,633.00	\$ 1,996.00	\$ 4,237.00	
SEPTEMBER	\$ 1,020.00	\$ 2,046.00	\$ 2,273.00	
OCTOBER	\$ 4,255.00	\$ 4,030.00	\$ 6,431.10	
NOVEMBER	\$ 1,120.00	\$ 6,478.00	\$ 2,027.00	
DECEMBER	\$1,923.00	\$ 1,370.00	\$ 593.68	
TOTALS	(\$ 33,148.00	(\$33,916.00	(\$42,546.58	
	Budgeted	Budgeted	Budgeted	
	\$30,000)	\$30,000)	\$35,000)	

٦

MOUNT JOY BOROUGH-ROW Permits App Date: 12/1/2018 - 12/31/2018

DECEMBER 2018 STREET OPENING PERMIT REPORT

PermitNo	App Date	Issue Date	Owner	Project Addr	Descript	Fee
ROW						
Remedia Complete						
180889	12/20/2018	12/20/2018	SERRANO CARMEN J	669 WOOD ST	remediate mechanical tee	\$75.00
180688	12/20/2018	12/20/2018	JARKOWSKY JOSEPH R JARKOWSKY WEN	667 WOOD ST	remediate mechanical tee	\$75.00
180887	12/20/2018	12/20/2018	FRY CHARLES L III & VICTORIA F	666 WOOD ST	Investigate mechanical tee	\$75.00
					Total Remedial 3	\$225.00
					Total ROW 3	\$225.00
					Total Permits: 3	\$225.00

MONTH	2016	2017	2018	2019
JANUARY	\$ 50.00	\$ 50.00	\$ 375.00	
FEBRUARY	\$100.00	×	\$ 75.00	
MARCH	\$450.00	\$ 50.00	\$ 130.00	
APRIL	\$ 50.00	\$100.00	×	
MAY	\$ 50.00	×	\$ 225.00	
JUNE	\$100.00	\$150.00	\$ 75.00	
JULY	\$150.00	\$100.00	\$ 150.00	
AUGUST	\$ -	\$ 50.00	\$ 300.00	
SEPTEMBER	ч Г	\$ 50.00	\$ 150.00	
OCTOBER	с 1	\$150.00	\$ 75.00	
NOVEMBER	\$ 50.00	×	\$ 300.00	
DECEMBER	\$100.00	\$ 50.00	\$ 225.00	
TOTALS	(\$1,100.00	(\$750.00	(\$2,080.00	
	Budgeted	Budgeted	Budgeted	
	\$1,000.00)	\$1,000.00)	\$1,000)	

MOUNT JOY BOROUGH-StormWater Permits App Date: 12/1/2018 - 12/31/2018

DECEMBER 2018 STORMWATER PERMIT REPORT

PermitNo	App Date	Issue Date	Owner	Project Addr	Descript	Fee
StormWa	ater					
Exemption Active	on 12/20/2018	12/28/2018	CARRERAS EDWARD M CARRERAS MINDY	512 FLORIN AVE	Install pool decking and filter pad for poo	\$50.00
		,,			Total Exemption 1	\$50.00
					Total StormWater 1	\$50.00

Total Permits: 1

\$50.00

MONTH	2016	2017	2018	2019
JANUARY	×	×	×	
FEBRUARY	\$50.00	\$ 100.00	\$ 100.00	
MARCH	\$300.00	\$ 250.00	\$ 325.00	
APRIL	\$400.00	\$ 250.00	\$ 200.00	
MAY	\$550.00	\$ 300.00	\$ 350.00	
JUNE	\$550.00	\$ 300.00	\$ 250.00	
JULY	\$375.00	\$ 350.00	\$ 375.00	
AUGUST	\$325.00	\$ 400.00	\$ 150.00	
SEPTEMBER	\$500.00	\$ 300.00	\$ 50.00	
OCTOBER	\$675.00	\$ 275.00	\$ 200.00	
NOVEMBER	\$250.00	\$ 100.00	\$ 50.00	
DECEMBER	\$100.00	×	\$ 50.00	
TOTALS	(\$4,025.00	(\$2,625.00	(\$2,100.00	
	Budget	Budget	Budgeted	
	\$2,500.00)	\$2,500.00)	\$2,500.00)	

MONTH	2016 \$ 700.00 \$ 755 850 00	2017 \$ 7,600.00 \$26 800 00	\$ 23,600.00 \$ 29,650.00
FEBRUARY	\$25,850.00	\$26,800.00 \$31 350 00	\$ 29,650.00
APRIL	\$ 3,500.00	\$ 2,900.00	မာ
MAY	\$ 3,850.00	\$ 50.00	θ
JUNE	\$ 750.00	\$ 50.00	ଚ
JULY	\$ 500.00	\$ 100.00	ଚ
AUGUST	\$ 50.00	\$ 250.00	ម
SEPTEMBER	\$ 150.00	\$ 150.00	θ
OCTOBER	\$ 200.00	\$ 50.00	ୢୄୄୄ
NOVEMBER	\$ 100.00	×	
DECEMBER			
TOTALS	\$67,400.00 (Budgeted	\$69,300.00 (Budgeted	\$69,700+ \$725 late fees = \$70,425
	\$62,000.00)	\$65,000.00)	(Budgeted \$68,000)

Mount Joy Borough

Zoning & Code Department

REPORT

To: Borough Council; Borough Manager

From: Stacie Gibbs- Zoning, Codes and Planning Administrator

Date: January 2, 2019

Re: 2018 ANNUAL REPORTS

MOUNT JOY BOROUGH-MultiSelect Permits App Date: 1/1/2018 - 12/31/2018 2018 ANNUAL PERMIT REPORT

Permit Type

Building

Above ground peel	Total by SubType:	and	Use:	1
Above ground pool	Total by SubType: Above ground pool	and	Use:	8
Com-Accessory	Total by SubType: Com-Accessory	and	Use:	1
Com-Addition	Total by SubType: Com-Addition	and	Use:	1
Com-Alterations	Total by SubType: Com-Alterations	and	Use:	10
Com-Building	Total by SubType: Com-Building	and	Use:	1
Com-Roof	Total by SubType: Com-Roof			1
Com-Use				
Extension of Time	Total by SubType: Com-Use			1
Inground Pool	Total by SubType: Extension of Time	and	Use:	2
other	Total by SubType: Inground Pool	and	Use:	2
porch roof	Total by SubType: other	and	Use:	1
Res- Manuf.Home	Total by SubType: porch roof	and	Use:	1
Res-above ground pool	Total by SubType: Res- Manuf.Home	and	Use:	1
Res-Accessory	Total by SubType: Res-above ground pool	and	Use:	1
·	Total by SubType: Res-Accessory	and	Use:	3
Res-Addition	Total by SubType: Res-Addition	and	Use:	2
Res-Alterations	Total by SubType: Res-Alterations	and	Use:	33
Res-Deck	Total by SubType: Res-Deck	and	Use:	5
Res-Duplex	Total by SubType: Res-Duplex	and	Use:	2
Res-Electrical	Total by SubType: Res-Electrical	and	Use:	1
	······································			_

Permit Type		
Building		
Res-Garage		
-	Total by SubType: Res-Garage and Use:	1
Res-Porch		
	Total by SubType: Res-Porch and Use:	1
Res-Renovations		
	Total by SubType: Res-Renovations and Use:	2
semi-detached		
	Total by SubType: semi-detached and Use:	8
SFD		
	Total by SubType: SFD and Use:	2
Townhouse		
	Total by SubType: Townhouse and Use:	23
	•	115
	Total Building	115
Demo		
Access. Struct demo		
	Total by SubType: Access. Struct demo and Use:	1
Com-Demo		
	Total by SubType: Com-Demo and Use:	1
Res-Demo		
		4
		6
	Total Demo	6
Electrical		
Comm - electric		
	Total by SubType: Comm - electric and Use:	1
Electrical		
	Total by SubType: Electrical and Use:	1
Res-Electric		
		1
	Total by Use: Total Electrical	3
	i otal Electrical	3
Mechanical		
	2	
	Total by SubType: and Use:	2
Res Alt.		
		6
	-	8
	Total Mechanical	8

Permit Type		
ROW		
	Total by SubType: and Use:	1
Emergency Repair		_
Freeze pipes	Total by SubType: Emergency Repair and Use:	5
	Total by SubType: Freeze pipes and Use:	1
naintenance	Total by SubType: maintenance and Use:	3
lew gas main		9
ew service	Total by SubType: New gas main and Use:	1
lew service	Total by SubType: new service and Use:	8
Remedial		_
lenew gas service	Total by SubType: Remedial and Use:	3
-	Total by SubType: Renew gas service and Use:	3
Repair	Total by SubType: Repair and Use:	1
teplace gas main		1
	Total by SubType: Replace gas main and Use:	1
Retire gas service	Total by SubType: Retire gas service and Use:	1
iewer lateral connect		
Vater Main	Total by SubType: Sewer lateral connect and Use:	1
	Total by SubType: Water Main and Use:	1
	Total by Use: Total ROW	30 30
ign		
vall sign		
ian aigu	Total by SubType: wall sign and Use:	1
	Total by Use: Total Sign	1
StormWater		<u>.</u>
Exemption	Total by SubType: Exemption and Use:	36
Small Project		
	Total by SubType: Small Project and Use:	2
	Total by Use: Total StormWater	38 38

Permit Type	
StreetSW	
	Total by SubType: and Use: 1
curb	
curb and sidewalk	Total by SubType: curb and Use: 1
	Total by SubType: curb and sidewalk and Use: 8
Driveway	Total by SubType: Driveway and Use: 3
ramp	
Replace Curb	Total by SubType: ramp and Use: 2
	Total by SubType: Replace Curb and Use: 1
Replace Sidewalk	Total by SubType: Replace Sidewalk and Use: 2
Sidewalk	
	Total by SubType: Sidewalk and Use: 5 Total by Use: 23
	Total StreetSW 23
Jse	
Motor Vehicle Storage	
lee.	Total by SubType: Motor Vehicle Storage and Use: 2
Jse	Total by SubType: Use and Use: 14
270-65.F Auto repair garage	Total by Use: 16
Jse	
	Total by SubType: Use and Use: 270-65.F 1 Total by Use: 270-65.F 1
	Total Use 17
Zoning	
carport	Total by SubType: and Use: 2
	Total by SubType: carport and Use: 1
Deck	Total by SubType: Deck and Use: 1
Driveway	
Fence	Total by SubType: Driveway and Use: 2
	Total by SubType: Fence and Use: 29
light Home Occupation	Total by SubType: Light Home Occupation and Use: 1
Wednesday, January 2, 2019	Page 4 of !
meanesday, sandary 2, 2013	

Permit Type		
Zoning		101 I.S. 0
Patio		
	Total by SubType: Patio and Use:	6
Pavilion		
Res-Garage	Total by SubType: Pavilion and Use:	1
Res-Galage	Total by SubType: Res-Garage and Use:	3
Res-parking		5
	Total by SubType: Res-parking and Use:	1
Res-private sidewalk		
	Total by SubType: Res-private sidewalk and Use:	1
Shed	Table Octavia Chadrand Univ	
Sidewalk crossing	Total by SubType: Shed and Use:	11
Sidemaik crossing	Total by SubType: Sidewalk crossing and Use:	1
Special Event	······································	-
	Total by SubType: Special Event and Use:	4
Temporary		
T 4	Total by SubType: Temporary and Use:	2
Tent	Total by SubType: Tent and Use:	1
	Total by Use:	1 67
270-63-7(Light Home Occupation Light Home Occupation		
	Total by SubType: Light Home Occupation and Use: 270-63-7(b)	
	Total by Use: 270-63-7(b)	1
270-66.D7 Home occupations Light Home Occupation		
	Total by SubType: Light Home Occupation and Use: 270-66.D7	
	Total by Use: 270-66.D7 Total Zoning	
		202

Total Permits: 310

MOUNT JOY BOROUGH-Violations: "1/1/2018 - 12/31/2018 2018 ANNUAL VIOLATION/CODE REPORT

Building	
Closed	
	Total number of Closed Building Violations: 3
Fire	
Closed	
	Total number of Closed Fire Violations: 4
Open	
	Total number of Open Fire Violations: 1
Property	
Closed	
	Total number of Closed Property Violations: 489
Open	
	Total number of Open Property Violations: 20
Zoning	
Closed	
	Total number of Closed Zoning Violations: 10

527

MOUNT JOY BOROUGH-Planning Permits : 1/1/2018 - 12/31/2018

2018 ANNUAL PLANNING PERMIT REPORT

Planning	App D	ate Sub	division	Parcel ID / Location	Approved	i App	licant
Final							
Approved							
180001	1/26/2018	MOUNT JOY	BOROUGH (10F-3-5A)	4507685700000 279 S BAR	4/2/2018 BARA ST	LAUREL HARVEST	T LABS,
				•	Total Final by S	Status: Approved	1
					Total by A	App Type: Final	1
Other					-		
Approved							
180002	3/28/2018	MOUNT JOY	BOROUGH (10F-3-5A)	4507685700000 279 S BAR	6/4/2018 BARA ST	DONSCO INC,	
				т	otal Other by S	Status: Approved	1
Denied							
180003	5/23/2018 Denied	MOUNT JOY 11/5/201	BOROUGH 8 (10E4-15-1	4509363200000 3) 40 DONEG	AL SPRINGS RI	MELHORN, SAND	RA R
			·		Total Other b	y Status: Denied	1
					Total by A	pp Type: Other	2

Total Permits: 3

MOUNT JOY BOROUGH-Violations: " 1/1/2018 - 12/31/2018 2018 ANNUAL STORMWATER VIOLATION REPORT

StormWater Closed Total number of Closed StormWater Violations: 6 Open

Total number of Open StormWater Violations: 1

7

MOUNT JOY BOROUGH-Rental Permits Issue Date: 1/1/2018 - 12/31/2018

2018 ANNUAL RENTAL LICENSE REPORT

Permit Type / SubType		Est Cos	Fee
Rental			
2018 Residential Rental			
	Total 2018 Residential Rental 536	\$0	\$70,450.00
	Total Rental 536	\$0	\$70,450.00
	Total Permits: 536	\$0	\$70,450.00

ANNUAL PLANNING REPORT




2018 MOUNT JOY BOROUGH



2018 MOUNT JOY BOROUGH PLANNING COMMISSION MEMBERS:

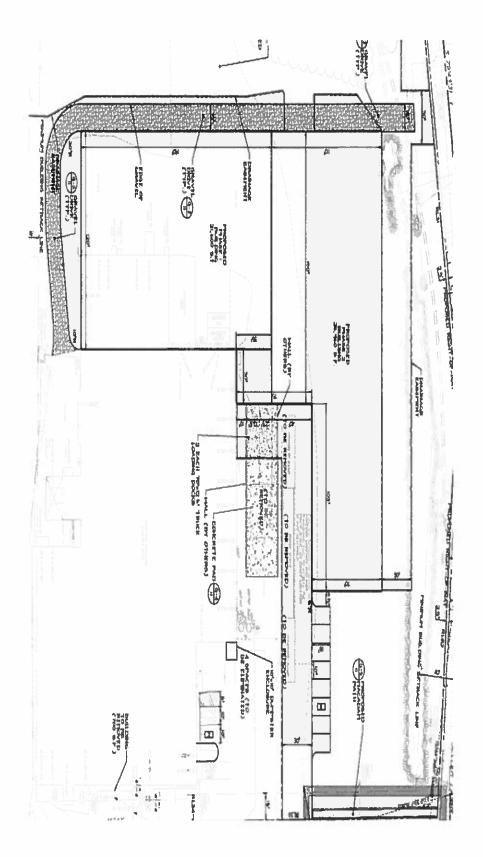
Wendy Melhorn – Chair Wendy Sweigart – Vice Chair Kyle Miller



John Rebman Josh Deering Steve Gault, Alternate

JANUARY 2018

- The Commission reviewed the existing Official Map for possible revisions.
- 950 for a proposed building expansion, off-street parking and stormwater facilities located on their property at 950 Square Street, Mount Joy, conditioned upon compliance with the comment letters. The Commission recommended Council approve a Preliminary/Final Land Development Plan for Square Deal
- behalf of the landowner. Agreement, and a Pedestrian Access Agreement for Square Deal 950, upon receipt of documents executed on The Commission recommended Council execute a Stormwater Management Agreement, Road Improvements



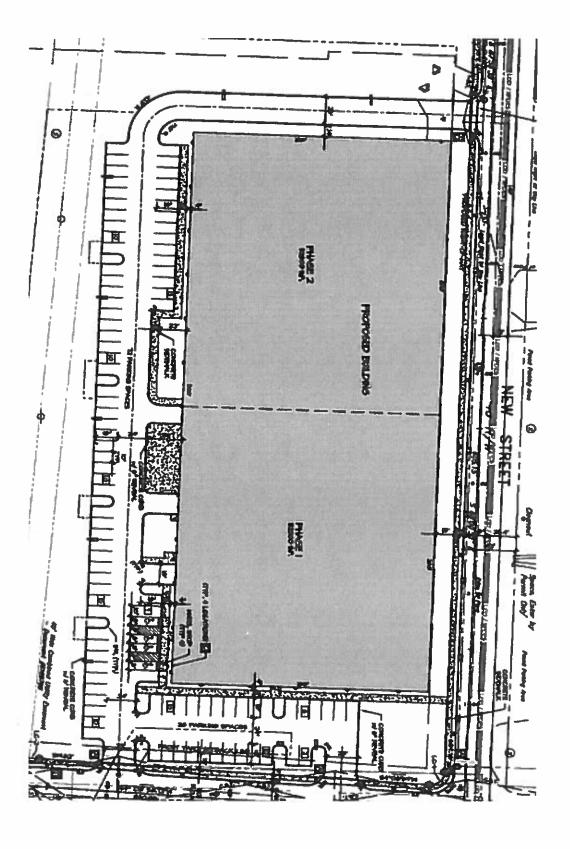
FEBRUARY 2018

No Meeting

MARCH 2018

- a property located at 279 S. Barbara Street., Mount Joy, PA, for the manufacturing of pharmaceuticals and six (6) inches outside the public right-of-way in order to limit damage to vehicles when parking or medicines. maneuvering adjacent to the proposed curb for Laurel Harvest Labs, 119 South Tree Drive, Lancaster, PA The Commission recommended Council approve a Waiver of Section 232-60.B(1) to reduce the curb reveal to 17602, to construct a 105,000 s.f. building, off-street parking, road improvements and stormwater facilities on
- Street., Mount Joy, PA, for the manufacturing of pharmaceuticals and medicines. off-street parking, road improvements and stormwater facilities on a property located at 279 S. Barbara required trees while still preserving adequate are for future maintenance of the proposed storm pipe system, for Laurel Harvest Labs, 119 South Tree Drive, Lancaster, PA 17602, to construct a 105,000 s.f. building, width of a storm water easement from thirty (30) feet to twenty (20) feet to allow for the placement of the The Commission recommended Council approve a Waiver of Section 240-45.B(4) to reduce the minimum
- road improvements and stormwater facilities on a property located at 279 S. Barbara Street., Mount Joy, PA, for the manufacturing of pharmaceuticals and medicines Labs, 119 South Tree Drive, Lancaster, PA 17602, to construct a 105,000 s.f. building, off-street parking, for Laurel Harvest Labs, upon receipt of documents executed on behalf of the landowners, for Laurel Harvest Easement, Deferred Improvements Agreement, and Agreement Providing for Grant of Public Right of Way The Commission recommended Council execute a Stormwater Management Agreement and Declaration of

on a property at 279 S. Barbara Street, Mount Joy, conditioned upon compliance with the comment letters. Harvest Labs for a proposed building, off-street parking, road improvements, and stormwater facilities located The Commission recommended Council approve a Preliminary/Final Land Development Plan for Laurel



MARCH 2018 (CONT.)

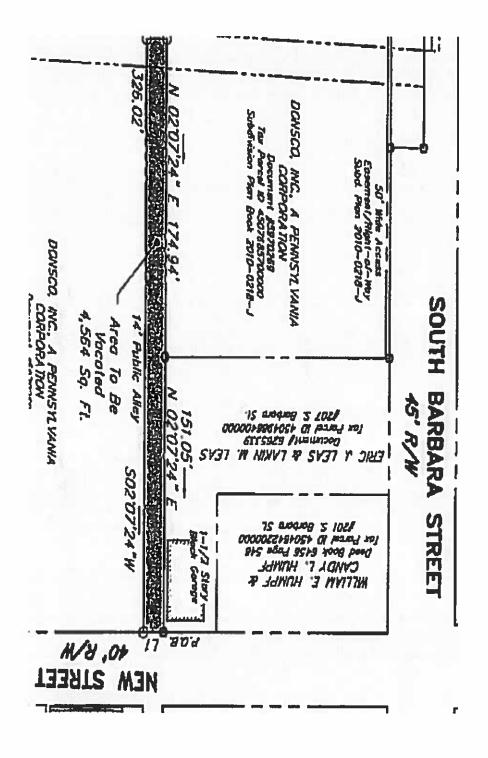
add more properties onto a list where only a handful have utilized the LERTA. No formal action was taken. School District when the Ordinance expires in three years to entertain the idea of spending time and money to to the existing LERTA property list. The Commission decided that it made sense to go to the County and County Ordinance and the School District Resolution and discussed the program to potentially add properties The Commission reviewed the Local Economic Revitalization Tax Assistance (LERTA) Ordinance, the

APRIL 2018

No meeting

MAY 2018

principal place of business located at 124 North Front Street, Wrightsville, PA 17368. extending southward 326' from New Street, formerly known as Engle Alley for Donsco, Inc., with a The Commission recommended Council approve a Petition to Vacate /Abandon a 14' wide alley,



JUNE 2018


No Meeting.

JULY 2018

No meeting.

AUGUST 2018

- Joy Train Station Transportation Safety Enhancement Project Phase 1 The Commission executed a letter of support for the Borough to apply for Multimodal Funding for the Mount
- The Commission reviewed and discussed regulations for Tiny Homes. No action taken at this time.



AUGUST 2018 (CONT.)

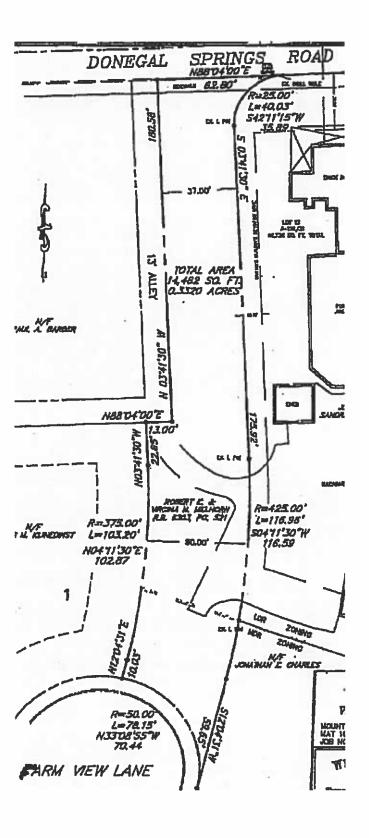
- The Commission discussed Air BnB's/Visitor House Rentals/Short-Term Rentals. No action was taken.
- ordinance as it is. The Commission reviewed the current sidewalk ordinance and action was taken to stand behind the current

SEPTEMBER 2018

No meeting.

OCTOBER 2018

- and draft amendments to the Ordinance to allow for tiny homes. The Commission recommended Council authorize staff and the Planning Commission continue discussions
- The Commission recommended Council deny approval of an ordinance for a Petition to Vacate a portion of an unopened street, known as the extension of Farmview Lane.



NOVEMBER 2018

- The Commission executed a letter in support of the Borough applying for a grant from the PennDOT Multimodal Transportation Fund for curbs, sidewalks, and ADA accessible ramps for 2019 and 2020 Borough paving projects.
- The Commission began review of the Official Map and drafted amendments.

DECEMBER 2018

No Meeting.


2018 MOUNT JOY BOROUGH



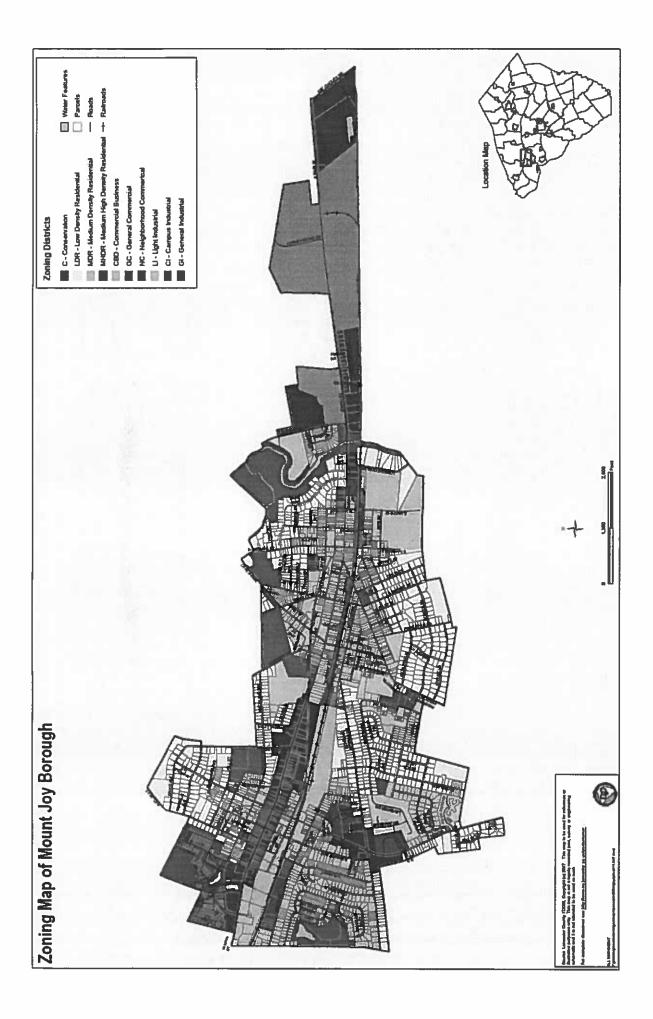
ANNUAL ZONING REPORT

ZONING HEARING BOARD MEMBERS: 2018 MOUNT JOY BOROUGH

Cindi Jerman – Chair Bob Marker, Vice Chair





Joe Kenneff, Esquire - Zoning Hearing Board Solicitor Michelle Parke, Court Reporter Michael Melhorn, Alternate Ned Sterling, Secretary Shelby Chunko George Leyh



MARCH 2018

An application was received, and a case was presented by the applicant, Robert E. Lefever, 13 Oakwood Lane, Lititz, PA 17543, for a Variance of §270-50.B for minimum lot area of one acre and a Variance of §270-50.B for minimum lot width of 150 feet, if a lot will not be served by public water and public sewage service prior to the occupancy of any principal building, at the property located on Clay Alley, Mount Joy, PA 17552, in the Neighborhood Commercial Zoning District. The Variances were approved.







10-1

BOROUGH OF MOUNT JOY STORMWATER MANAGEMENT REPORT

TO: Mount Joy Borough Council

FROM: Dave Salley, Stormwater Enforcement Officer

DATE: January 2, 2019

RE: Stormwater Management Report for December 2018

Violations:

• Advanced Auto Parts inspection- Inspected washout and sinkhole repairs next to stormwater structures. Repairs where satisfactory.

Stormwater Management:

- Leaf Collection Data- Reported leaf collection data to LCSWMA and the Borough's MS4 annual report
- Private stormwater issues- Due to the heavy amount of rain, staff has been responding to multiple stormwater issues. Staff has been responding to each concern and meeting with residents on a case by case basis.
- Borough Basin behind the Public Works facility- ARRO engineering will be presenting information and options to the Public Works Committee on January 14, 2019 meeting
- Gathering cost opinions for stormwater pipe replacements on Locust Lane

Activities:

- Council Meeting
- Public Works Committee Meeting
- 902 grant meeting with DEP- Staff organized a meeting with a representative from DEP to discuss requirements and funding options pertaining to the 902 grant. Staff also gave a tour of the compost facility.
- LCSWMA Roundtable- Yearly discussions about recycle topics throughout the county and grants that are available for municipalities.
- UGI meeting with municipalities- UGI met with Lancaster County municipalities to share what issues boroughs and townships have been facing with UGI. (emergency digs, lack of communication, planned pipe replacements, and personnel problems)
- American Public Works Association (APWA) winter weather outlook

10 -1



BOROUGH OF MOUNT JOY PUBLIC WORKS DEPARTMENT MEMORANDUM

TO: Sam Sulkosky, Borough Manager

FROM: Dennis Nissley, Public Works Director

DATE: January 2, 2019

RE: Public Works Department Activities for December 2018

Following is a list of activities for the Public Works Department for December 2018:

- Parks Leaf clean-up
- Parks Repairing and painting picnic tables
- Parks Tree trimming
- > Parks Regular Park and playground inspections
- PW Leaf collection was scheduled to end on December 7th. Staff did pick up leaves on the Monday the 10th and Tuesday the 11th in areas that were missed or leaves were put out on the last day.
- > PW = Clean stormwater inlets
- PW sold the following items on Municibid on-line auction: Fisher snow plow -\$2700, John Deere snow blower - \$435, Blade sharpener - \$360, for a total of \$3495.
- Stormwater We continue to monitor stormwater facilities due to excess rain amounts.
- Signs Replacement and repairs as needed
- Compost Site We have been hauling excess dirt from the compost site to the Advanced Disposal landfill near Elizabethtown. The new leaves have been placed in windrows and the composting process is beginning by regularly turning the windrows.
- > Attend Borough Council meeting and Public Works meeting
- Attend various staff meetings
- Meet with Chris Bosnyak from DEP to discuss the DEP 902 recycling grant and begin gathering information for the grant application.
- > Attend bi-weekly meeting with Gannett Fleming about the train station.
- > Meet with a homeowner on Midway Rd. concerning downspout piping.
- Attend meeting with municipal representatives and UGI to discuss street openings and restoration.
- Meet with Dynatech representative to discuss a new generator for the borough office.

10-K

To: Mayor Bradley, Mount Joy Borough Councilors & Samuel Sulkosky, Borough Manager

From: Joseph Ardini

December 2018 Authority Administrator Report

- 1. Water Plant Project:
 - Evoqua was onsite to test signals from the equipment to the PLC.
 - Water Treatment Plant process piping installation and equipment is approximately 86% complete.
 - Resin for the Nitrate and Softener units were completed.
 - Mechanical and Plumbing work at the water plant is 98% complete.
 - The storm water infiltration basin at the water plant continues.
 - Handrail Installation at the water plant is about 75% complete.
 - The Electrical, Mechanical and Plumbing work at the well continues with about 1% remaining.
- 2. Fire hydrant flushing of the entire distribution system for the year was completed.
- 3. Nitrate Resin Replacement Project at the Carmany Road Water Plant: the first unit was taken off-line; resin and bedding were removed and work on the unit has started.



TO: Public

FROM Samuel Sulkosky, Borough Manager

DATE: January 3, 2019

RE: January 7, 2019, Manager's Report

Administration:

• PLGIT – Current yield as of 1-2-2019 is 2.50%. No transactions.

Marietta Avenue Pedestrian Project: ROW offers are being processed.

Jacob Street Bridge: Awaiting bidding of project by PennDOT.

Other Items of Note:

- Public Works Committee meeting.
- Public Safety Committee meeting.
- County manager's meeting.
- Gannett Fleming meeting.
- Chamber of Commerce meeting.
- Met with Allen Miller with HUB Insurance on Borough's renewal of General Liability, Property and Cyber Insurance for 2019.
- Lancaster County State Legislators meeting Warwick Township.
- Direct Energy Seminar.
- LSATS UGI meeting.
- Regional Recycling & Planning Coordinator Department of Environmental Protection.
- Matthew Kofroth, Watershed Specialist Lancaster County Conservation District Dirt & Gravel/Low Volume Roads Program.
- House of Representatives Citation for former Council President Charles Glessner.

Borough of Mount Joy Lancaster County, Pennsylvania Resolution No: 01-19

The following meetings will be held from January 1, 2019 through December 31, 2019 in Council Chambers of the Borough Municipal Building, 21 East Main Street, Mount Joy, PA:

Mount Joy Borough Council First Monday at 7 PM Except September 9 Except November 4, meeting begins at 6 PM

Council Administration and Finance

Committee Fourth Thursday at 6:30 PM Except November 21 and December 19

Council Public Safety Committee

Fourth Monday at 6:30 PM Except May 20 and December 16

Civil Service Commission

Fourth Monday at 5:30 PM as needed Except January 7, meeting begins at 5 PM Except May 20 and December 16

Council Public Works Committee

Second Monday at 6:30 PM Except September 16

Mount Joy Borough Authority First Tuesday at 4 PM Third Tuesday at 4 PM Except January 2 and November 6

Authority Finance Committee

March 6 at 5 PM March 27 at 5 PM July 10 at 5 PM November 13 at 5 PM

Authority Administration Committee

February 26 at 5 PM June 25 at 5 PM October 22 at 5 PM

Planning Commission

Second Wednesday at 7 PM

Zoning Hearing Board Fourth Wednesday at 7 PM Except November 20 and December 18

DULY ADOPTED this <u>7</u> day of January 2019, by the Borough Council of the Borough of Mount Joy in lawful session duly assembled.

BOROUGH OF MOUNT JOY Lancaster County, Pennsylvania

Attest: _____

(Assistant) Secretary

By:_

(Vice) President Borough Council



December 13, 2018

Stacie M. Gibbs Code Enforcement Officer Borough of Mount Joy 21 East Main Street Mount Joy, PA 17552

SUBJECT: Final Subdivision & Land Development Plan for Laurel Harvest Labs

Dear Stacie:

On behalf of the applicant, Laurel Harvest Labs, LLC, I am requesting a 90-day time extension in accordance with Section 240-29 of the Borough Subdivision and Land Development Ordinance to allow a delay in recording of the above referenced plan. In response as to the reason for the delay, the applicant stated the following:

The applicant learned this past week that its application for a license was denied (along with all other applications in the State). The State is requiring a revised application to be submitted by mid-January with a 30-day approval timeframe. This pushes us out into mid to late February for green lighting the project. We are appreciative of Mount Joy Borough's patience and support throughout the process.

Please contact me if you have any questions.

Sincerely, ELA GROUP, INC.

Sidney R. Kime, Jr., RLA, FASLA Senior Project Manager

cc: Andrew Daage Don Mann D.J. Risk & Syron Garmin

F:\Data\1058 Laurel Harvest Labs\1058-001 South Jacob Street LD Plans\Correspondence\2018-12-13 Time Extension to Borough.docx

Central PA Office 2013 Sandy Drive, Suite 103 State College, PA 16803 (814) 861-6328 Western PA Office 408 North Main Street, Suite 200 Butler, PA 16001 (724) 220-6850

Borough of Mount Joy Lancaster County, Pennsylvania

Resolution No. 02-19

A RESOLUTION OF THE BOROUGH COUNCIL OF THE BOROUGH OF MOUNT JOY, LANCASTER COUNTY, PENNSYLVANIA, REDUCING EMPLOYEE CONTRIBUTIONS TO THE POLICE PENSION PLAN FOR THE YEAR 2019.

WHEREAS, the Borough of Mount Joy (Borough) established by Ordinance enacted February 1, 1965, as amended from time to time, a Police Pension Fund; and

WHEREAS, the Police Pension Laws of the Commonwealth of Pennsylvania provide that the Borough may, by resolution, adopt regulations concerning the administration of, and the calculation of amount to be paid from the Fund; and

WHEREAS, by and through a Collective Bargaining Agreement (CBA) between the Borough and the Mount Joy Police Officers Association, it is provided that, in relevant part, "The contribution rate by full-time police employees to the retirement fund shall be reduced from three percent (3%) of pay up to Social Security base to no contribution beginning January 1, 1985, provided an actuarial study shows that the condition of the police pension fund is such that payments into the fund by full-time police employees may be eliminated, and that if such payments are eliminated, the Borough will not be required to keep the fund actuarially sound," and

WHEREAS, Act 205 of 1984, as amended by Act 44 of 2009, provides for a pension distress scoring system, where a funding ratio of ninety percent (90%) or greater designates the pension as having no distress; and

WHEREAS, the most recent Actuarial Valuation Report for the Borough of Mount Joy Police Retirement Plan for the period January 1, 2017 through December 31, 2017, determined that the Borough was assessed by the Municipal Pension Reporting Program (MPRP), formerly the Public Employee Retirement Commission (PERC), to have a funding ratio of 106% for year ending December 31, 2017, and

WHEREAS, based on this most recent data, the Borough of Mount Joy Police Retirement Plan is financially strong and actuarially sound;

NOW, THEREFORE, BE AND IT IS HEREBY RESOLVED, by the Borough Council of the Borough of Mount Joy, that Resolution No. 02-19, in accordance with pension regulations and consistent with Article 7, Section B of the CBA, it is resolved and enacted as follows:

That the Borough Council hereby establishes employee pension contributions for full-time police employees at a rate of zero percent (0%) for the 2019 calendar year.

AND BE IT FURTHER RESOLVED, that a copy of this resolution be transmitted to the Mount Joy Police Officers Association.

ADOPTED, by the Council of the Borough of Mount Joy, at a public meeting this 7th day of January 2019.

ATTEST:

(Assistant) Borough Secretary

Borough Council (Vice) President

[BOROUGH SEAL]

Samuel Sulkosky

From: Sent: To: Subject: Attachments: Paula McAdoo <pcmcadoo@comcast.net> Monday, October 8, 2018 11:40 AM Samuel Sulkosky 5k proposal image.png

Paula's School of Baton, would like to have a 5k run in Mount Joy on Sat April 27, starting at 8:00am.

The race would be for the Mount Joy community and to help raise funds for the children at our school who travel each summer to their National Competition.

raising funds for these young ladies would help reduce their costs of travel, hotel stay and their entry fees at the national event.

Our school has been here in Mount Joy, for 34 years. We work with studentsages 3 and older and from 12 school districts throughout Lancaster, York and Harrisburg areas. These young students spend countless hours preparing and practicing for their national event.

Our school would have over 30 parents willing to help with the event, whether it be here at our school for registration or throughout the course to assist with any thing that would be needed to keep it running smoothly and to not hinder traffic or the community in any way.

I have attached a copy of the route we looked at, however, we are not against any changes that you feel need to be made to make this a success.

I have briefly met with Samuel, Chief Williams and other Borough workers to get the general plan in motion and things we would need to do, and hope that we can make this a fun event for the community!

Please let me know if you have questions or if I need to do anything further at this point.

Paula McAdoo Paula's School of Baton

www.PSBTwirl.com 717 653 8519

	Sat	ŝ	12	61	26	
January 2019	Fri	7	=	18	25	
	Thu	~	10	17	24 Admin / Finance 6:30 PM	31
	Wed	2 Authority 4 PM	9 Plan. Com 7 PM	16 Christmas Tree Collection	23 ZHB 7 PM	30
	Tue	1 OFFICE CLOSED	~	15 Authority 4 PM Christmas Tree Collection	22	29
	Mon		7 Council 7 PM Civil Service Com. 5 PM	14 Public Works 6:30 PM Christmas Tree Collection	21	28 Public Safety 6:30 PM
	Sun		e	13	20	27